Environment and Social Screening Report

October: 2020

Project ID: P154990

Construction of 2 Room Classroom Block with Toilet Block for Boys & Girls at Govt. Upper Primary school Reban, Shopian (J&K)

(Jhelum & Tawi Flood Recovery Project)

Prepared by PWD (R&B) Kashmir: Government of Jammu & Kashmir for the World Bank.

Contents

EX	ECU	ΓΙΥΕ	SUMMARY	3
IN	ΓROD	UCT	TION	5
	1.1	Pro	ject Background	5
	1.2	Pro	ject Development Objective	5
	1.3	Sub	p-project Background	6
	1.4	Sub	p-project Description	6
	1.5	Obj	ective of the Environmental and Social Screening	10
	1.6	Met	thodology of Environment and Social Screening Study	10
2	Env	ironr	ment and Social Findings	10
2	2.1	Env	vironmental Issues	10
2	2.2	Soc	cial issues	10
	2.2.	1	Issue of land acquisition	10
	2.2.	2	Issue of livelihood	11
	2.2.	3	Environmental and social Management Plan	11
	2.2.	4	Public Consultation	12
	App	endi	ix-A: Environment and Social Screening	14
	App	endi	ix-B: Revenue Record (in Urdu)	21
	App	endi	ix-C: Public consultation (09.08.2018)	25
	App	endi	ix-D Public consultation (02.07.2020)	26
	App	endi	ix E: Consultation with Lambardar (02.07.2020)	28
	App	endi	ix F: Consultation Photographs (02.07.2020)	29

EXECUTIVE SUMMARY

The devastating floods of September 2014 show negative impact on socio-economic aspects of the Union Territory of J&K and massive infrastructure damages in Jammu & Kashmir and specifically in Kashmir division. In response, a mission of the World Bank visited the Union Territory of J&K during February 1-6, 2015 in order to produce a rapid multi-sectoral assessment report of the damages and needs. The RDNA estimates the total damages and loss caused by floods at about INR 211,975 million (US\$ 3,550.45), most of it to housing, livelihoods, and roads and bridges, which combined represented more than 70% of the damages in terms of value. Public service infrastructure and equipment of hospitals and education centers were also severely damaged and are still not fully operational.

Based on the RDNA results and discussions with the GOJ&K, the "Jhelum and Tawi Flood Disaster Recovery Project (JTFRP)" will focus on restoring critical infrastructure using international best practice on resilient infrastructure. One of the sectors badly hit during the floods was education (school/college), the restorations of which have been included in the Component-1 of the World Bank investment.

Govt. Upper Primary School, Reban (Shopian) lies within the coordinates of 33°72′53 ″ N and 74°82′77″ East. The school was damaged by the floods due to its location along the bank of stream Tongri, a tributary of Rambiar stream (knows for its high erosive capacity). A part of the existing infrastructure was washed away by the floods.. In view of this "Construction of 2 roomed classroom block with Toilet Block for Boys & Girls at Govt. Upper Primary school Reban, Shopian" J&K, India has been included in the JTFRP.

Subprojects under "Jhelum and Tawi Flood Recovery Project" have a prior requirement of screening which is based on three categories; viz., nature of the project, size of the project and location of the project that is sensitive area criteria. The objective of Environment and social screening is to identify the potentially significant environmental/social issues of the sub-project at an early stage for detailed Environmental and Social impacts.

The proposed sub-project does not require any land acquisition since the sub-project

is being proposed inside the existing school premises. The revenue record attached revealed that the sub-project is being proposed upon government land under khasra number 752/123 (min) and is Banjar Qadeem (waste land since ages) which is under illegal occupation. The total government land under khasra number 752/123 (min) is 16602.24 sqm. Out of the total government land School is functional upon 2526.9 sqm and requirement of subproject is only 231sqm. A total of 8616.95 sqm is under illegal occupation of different people as per revenue record but this is not the land where the school building is proposed. This may be nearby land and not the land parcel over which the sub-project is proposed.

Public consultations were undertaken during the site visits in the sub- project areas on 09-08-02018 and thereafter on 02-07.2020. Various stakeholders such as teachers, people from administration, students, and community members were informed about the proposed sub-project and their views were obtained.

The screening study reveals that there are no likely significant environmental or social impacts of the proposed sub-project since there is no acquisition of land or any other asset. Therefore, no further study such as SIA or EIA needs to be undertaken.

INTRODUCTION

1.1 Project Background

In September 2014, J&K experienced torrential monsoon rains in the region causing major flooding and landslides. The continuous spell of rains from September 2-6, 2014, caused Jhelum and Chenab Rivers as well as many other streams/tributaries to flow above the danger mark. The Jhelum River also breached its banks flooding many low-lying areas in Kashmir, including the capital. In many districts, the rainfall exceeded the normal by over 600%. Due to the unprecedented heavy rainfall the catchment areas particularly the low lying areas were flooded for more than two weeks. Some areas in Kashmir and in urban Srinagar and Anatnag stayed flooded for 28 days. Water levels were as high as 27 feet in many parts of Srinagar.

Based on the Rapid Damage Needs Assessment (RDNA) results, restoration works underway, and discussions with the GoJ&K, the project will focus on restoring critical infrastructure using international best practice on resilient infrastructure. Given the Union Territory of J&K's vulnerability to both floods and earthquakes, the infrastructure will be designed with upgraded resilient features, and will include contingency planning for future disaster events. Therefore, the project aims at both restoring essential services disrupted by the floods and improving the design standard and practices in the Union Territory of J&K to increase resilience.

1.2 Project Development Objective

The Project Development Objective (PDO) is to support the recovery and increase disaster resilience in targeted areas of the Union Territory of J&K, and increase the capacity of entities the Union Territory of J&K to respond promptly and effectively to an eligible crisis or emergency.

The project is comprised of the following seven components:

- I. Reconstruction and strengthening of critical infrastructure (US\$60 million)
- II. Reconstruction of roads and bridges (US\$80 million)
- III. Restoration of urban flood management infrastructure (US\$50 million)

- IV. Strengthening and restoration of livelihoods (US\$15 million)
- v. Strengthening disaster risk management capacity (US\$25 million)
- VI. Contingent Emergency Response (US\$0 million)
- VII. Implementation Support (US\$20 million)

1.3 Sub-Project Background

The objective of this component of the "Jhelum and Tawi Flood Recovery Project" is to support the reconstruction/restoration of damaged public buildings, such as schools, higher education buildings, hospitals, fire stations, and selected block and district offices, and other important public buildings. It will include the restoration of partially damaged structures and the reconstruction of fully damaged structures, including equipment and furniture. The component will finance infrastructure and equipment damaged by the disaster, and improvements to current structures to increase resilience. Assessments will be carried out to determine the extent of structural integrity and retrofitting/reconstruction needs. For colleges/schools, the reconstruction will be focused on replacement of damaged buildings. The component will also finance the repair and reconstruction of damaged hospitals, higher education, fire station, and other public buildings, including the procurement of equipment/furniture, etc.

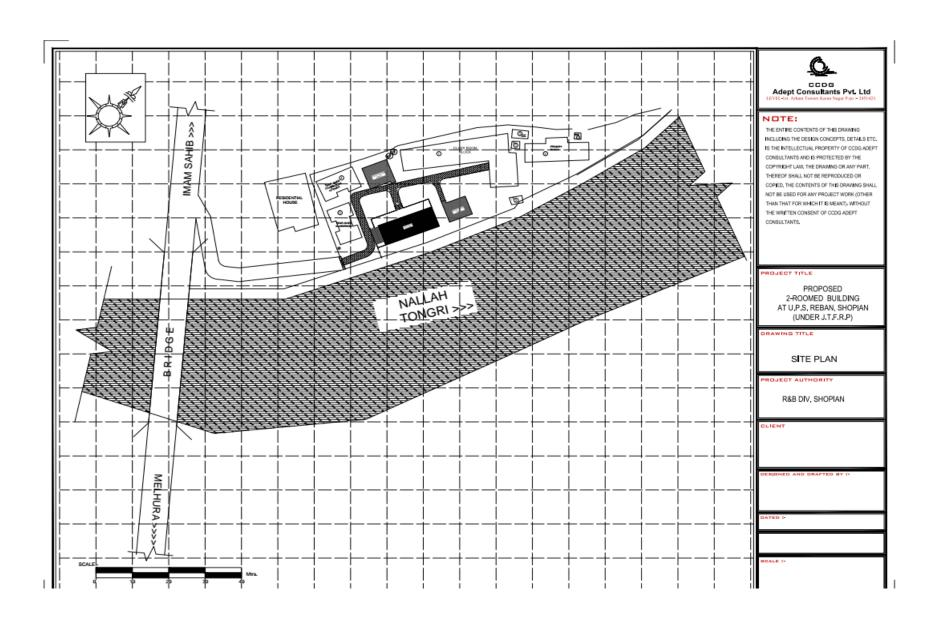
1.4 Sub-Project Description

The proposed sub project Construction of 2 roomed classroom blocks with Toilet Block for Boys & Girls at Govt. Upper Primary school Reban, Shopian, J&K, India is funded by World Bank. The Project Implementation Unit (PIU) for this sub-project will be Public Works (R&B) Department, (Kashmir) Govt. of Jammu & Kashmir.

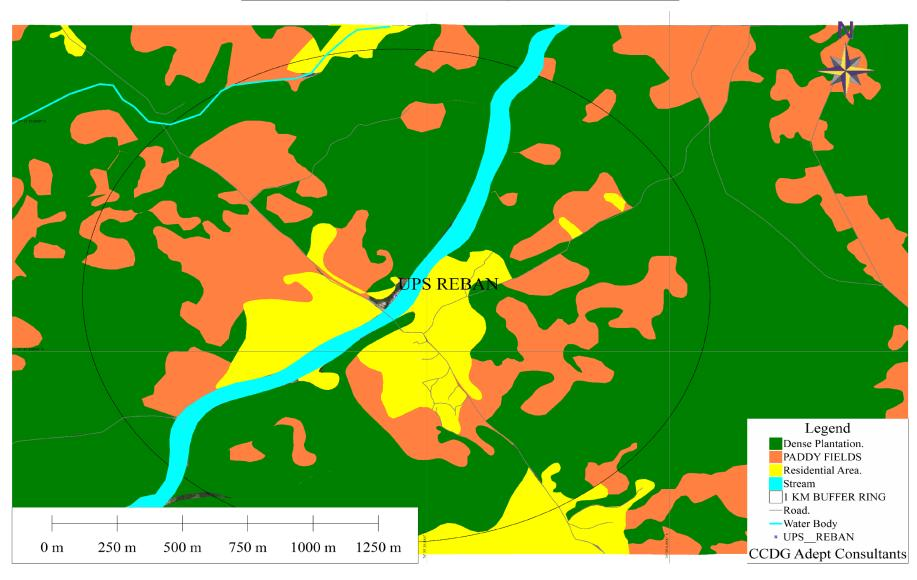
The classroom block will accommodate 02 classrooms. Besides separate washrooms blocks will be constructed for student's convenience with multiple cubicles. The execution of this sub-project will result in effective academic activities. The design of these blocks has taken into consideration the seismicity of the region and other factors. Planning principles and design considerations have also been reviewed and incorporated into the site planning process whenever possible. The buildings shall rest on RCC Raft / Pile foundation with plinth beams as per design. RCC Frame structure has been proposed with non load bearing panels of bricks/ hollow block (110 mm brick

work and 200 mm hollow block) masonry in cement for the building. RCC slab shall be laid over and shall be provided with steel roof truss with colour coated CGI sheets in accordance with structural design. Wooden frames of designed section shall be provided for doors, /Windows and glazed/panelled shutters wood or equivalent shall be provided in accordance with the approved architectural design. The wood work shall be painted / polished with paint of approved quality. The floor shall be of Kota/Terrazzo/ Vitrified Tiles/ Granite as per the norms freezed in CPWD cost index. All other areas including ceiling shall be cement plastered and finished with POP and emulsion paint of approved shade. The ceilings of classrooms shall be of gypsum board false ceiling. The toilets shall be provided with concealed sanitary and plumbing pipes/fittings with the requisite fixtures, chinaware etc. in accordance with the approved specifications

Lay out plan of school



Environmental Screening Of UPS Reban



1.5 Objective of the Environmental and Social Screening

Subprojects under "Jhelum and Tawi Flood Recovery Project" commonly known as JTFRP have a prior requirement of screening which is based on three categories; viz., nature of the project, size of the project and location of the project that is sensitive area criteria. Based on this assessment, sub-projects with potentially significant environmental/ social issues are identified at an early stage for detailed Environmental/ Social impacts. Evaluate all the available information on environmental and social aspects as provided in the ESDS and assess, based on the level of expected environmental and social impacts including any field visits, whether the proposed subproject is classified in different categories as per World Bank guidelines.

1.6 Methodology of Environment and Social Screening Study

The environment and social screening for the subproject has been carried out at the site by making use of an Environment and Social Screening Checklist (Appendix–A) that contains the relevant questions for identification of anticipated environment and social impacts due to execution of the subproject.

2 Environment and Social Findings

2.1 Environmental Issues

The project is not anticipated to have adverse significant or irreversible negative environmental impacts neither during the construction phase, nor at operation phase. Impacts of the construction phase will be typical for all medium scale construction activities, short-term/ temporary and limited to the project site. Since, the proposed site is the Govt. land under existing school campus. No Impacts either small, medium or large scale shall be encountered during the operation phase as the same comprises of academic activity only. There are no sensitive areas like specially protected areas or threatened or endangered endemic species in or near the project.

2.2 Social issues

2.2.1 Issue of land acquisition

The proposed sub-project does not require any land acquisition since the sub-project

is proposed inside the existing school premises which was built upon government land. The revenue record revealed that the sub-project is being proposed upon government land under khasra number 752/123 (min) and the land is Banjar Qadeem (waste land since ages) (Appendix B). The total government land under khasra number 752/123 (min) is 16602.24 sqm and school is functional upon 5 kanals of land i.e. 2526.9 m². The total requirement as per the technical design is only 231 m². The same has been confirmed by order of Tehsildar (Revenue officer) vide no. 572/G/The/2NP dated 10.01.2017, the entry of which has been made in the revenue record (Appendix B). Therefore, proposed sub-project does not involve any land acquisition and it is coming up on the government land.

2.2.2 Issue of livelihood

There is no adverse impact on the livelihood of anyone since the proposed sub-project is inside the premises of the existing school. Presently, there is no agricultural activity on the land over which the construction is proposed under JTFRP. Hence, no impact on livelihood will be encountered during the construction or operation phase.

Positive impacts will be anticipated in terms of employment opportunity as many skilled, semi-skilled and un-skilled personnel will get direct and indirect employment during construction phase.

2.2.3 Environmental and social Management Plan

A sound Environmental and social Management Plan (ESMP) will be prepared and it will provide specific actions deemed necessary to assist in mitigating the environmental impacts, addressing grievances of people arising out of the subproject related activities and labour management beside other requirements. ESMP will guide the environmentally-sound execution of the subproject, and ensure efficient lines of communication between the implementing agency, project management unit, and contractors. The ESMPs will form part of the bid document and to be reviewed during implementation. The ESMP will be included in the contractual clauses and will be made binding on the contracting firm.

3 Public Consultation

In compliance with the ESMF, public consultations were undertaken during the site visits in the sub- project areas on 09-08-02018, and 02-07-2020. Stakeholders (school, administration, teachers, students, villagers, revenue officials and people who are directly or indirectly involved with the sub-project) were informed about the proposed activities and their views were obtained. Minutes of meeting obtained during public consultation and signature sheets along with photographs annexed as appendix C, D, E & F. In the minutes of meeting people confirmed that as revealed in revenue record the land is government land and there is no agricultural activity inside the school premises.

Issues discussed

- Need of the subproject and its proposal.
- Land ownership as per revenue record.
- Current facilities.
- Project and its source of assistance i.e. World Bank. Its implementation /execution etc.
- Inconveniences during construction phase with academic activities.
- Study of Environment and Social Screening requirements.
- Potential impacts during execution phase.
- Environmental and Social Policy of World Bank.
- Protection and conservation aspects of environmental attributes
- Grievance Redressal Mechanism for the subproject.

Outcome and suggestions

The following suggestions were received:

- Proper barricading of construction site during construction phase so that any untoward incident can be avoided in the school premises.
- That mitigation measures should be effective during construction phase.
- That those activities which cause major disturbances should be executed before and after school timing so that academic activity should not be affected.

• That there is no agricultural activity or construction of any kind on the proposed site of sub-project and is inside of existing school premises.

PW (R&B) department, Kashmir as PIU/ implementing agency ensured that the requisite social and environmental mitigation measures shall be incorporated in ESMP and public consultation shall be a regular process during all stages of the sub-project to solve any issues arising out of the proposed works.

Therefore, based on the findings during survey, there are no adverse significant environmental as well as social impacts in sub-project area, hence no further special study or detailed environmental impact assessment (EIA)/ Social impact assessment (SIA) needs to be undertaken.

Appendix-A: Environment and Social Screening

Part A: General Information

1. Name of the sub-project	Toil Prin	estruction of 02 Room Block with Separate et Block for Boys and Girls at Govt. Upper hary School, Reban (Shopian) Jammu and hmir, India							
2. Type of proposed activity (tick the applicable option and provide details)									
 Road 	Х								
Bridge	Х								
Fire Station	Х		-						
 Hospital/Health Facility 	Х								
 Educational Institute 	,	✓	Govt. Upper Primary School, Reban						
Building for Livelihoods	Х								
Flood Infrastructure Related	Х								
Other Public Building	Χ								
Any Other (Please Specify)	Х								
3. Location of the proposed sub-	proje	ect							
Name of the Region			Kashmir (U.T. of J&K)						
Name of the District		Shopian							
Name of the Block		Shopian/wachi							
Name of the Settlement			Melhuru						
 Latitude 			33° 72′53 ″ N						
 Longitude 		74 ° 82′77 " East							
4a. Proposed Nature of Work (ti	ck the	e ap	plicable options)						
Minor Repairs		X							
Major Repairs/Rehabilitation		X							
Upgrading/Major Improvement		Х							

Expansion of the facility	X
New Construction	✓
Any Other	X
4b. Size of the sub-project (approx. area in sq. mt/hac or length in mt/km, as relevant)	195 sq.m(classroom block) 36 sq.m (washroom block)
5. Land Requirement (in hac./sq.mt.)	
Total Requirement	231 sq.m (available)
Private Land	Not required
Govt. Land	231 m²
Forest Land	Not required
6. Implementing Agency Details (sub-	project level)
Name of the Department/Agency	PW(R&B) Deptt.Kashmir
Name of the contact person	Mr. Abdul Qayoom Kirmani
 Designation 	Superintending Engineer
 Contact Number 	9419951666
E-mail Id	sernbcrp@gmail.com
7. Screening Exercise Details	
Date on which it was carried out	09-08-2018 & 02.07.2020
Name of the Person	Mr. Kaiser Rafiq
Contact Number	8713927709 / 7006382221
E-mail Id	rafiq.kaiser@yahoo.com

Part B (1): Environment Screening

	Question	Yes	No	Details					
1.	Is the sub-project located in whole or part within 1 km of the following environmentally sensitive areas?								
a.	Biosphere Reserve		NO						
b.	National Park		NO						
C.	Wildlife/Bird Sanctuary		NO						
d.	Wildlife/Bird Reserve		NO						
e.	Important Bird Areas (IBAs)		NO						
f.	Habitat of migratory birds (outside protected areas)		NO						
g.	Breeding/Foraging/Migratory route of Wild Animals (outside protected areas)		NO						
h.	Area with threatened/rare/ endangered fauna (outside protected areas)		NO						
i.	Area with threatened/rare/ endangered flora (outside protected areas)		NO						
j.	Reserved/Protected Forest		NO						
k.	Other category of Forest		NO						
I.	Wetland		NO						
m.	Natural Lakes		NO						
n.	Rivers/Streams	Yes		Tongri stream a tributary of Rambiar flows adjacent to the school.					
0.	Swamps/Mudflats		NO						

p. Zo	ological Park		NO								
q. Bo	tanical Garden		NO								
4. Is t	I. Is the sub-project located in whole or part within 500 mts. of any of the										
foll	following sensitive features?										
a. Wor	ld Heritage Sites		NO								
	aeological monuments/ s (under ASI's central/state		NO								
Build liste	oric Places/Monuments/ dings/Other Assets (not d under ASI list but sidered locally important or		NO								
	gious Places (regionally or lly important)		NO								
e. Res	ervoirs/Dams		NO								
f. Can	als		NO								
Rive	lic Water Supply Areas from ers/Surface Water les/Ground Water Sources		NO								
	at is the High Flood Level in sub-project area?		uage in ge at Sa	feets, 115218 cusec ngam.							
like likel	ny scheduled/protected tree Chinar, Mulberry or Deodar y to be affected/ cut due to project?		NO								
land area	e sub-project located in a slide/heavy erosion prone or affected by such a lem?		NO								

7. Is sub-project located in an area that faces water paucity or water	NO	
quality issues?		

Ра	Part B (2): Result/Outcome of Environmental Screening Exercise						
1.	Environment Impact Assessment Required	No					
2.	Environment Clearance Required	No					
3.	Forest land Clearance/Diversion Required	No					
4.	Tree Cutting Permission Required	NO					
5.	ASI (Centre/State) Permission Required	No					
6.	Permission from ULB/Local Body/Department Required	Yes Permission for building construction will be required from Town Area Committee					
7.	Any other clearance/permission required	Yes Various Statutory clearances and NOC's / PUC's for establishment or operation of, stone crushers, generators, vehicles etc shall be required to be obtained by the Contractor from the concerned authorities. Construction material will be procured only from permitted sites and licensed /authorized quarries/ borrow sites.					

Part C (1): Social Screening

1. Does the sub-project activity require acquisition of land?									
Yes		No	\checkmark						

		Private Land	(sq mts/hac.)	No			
Give the following de	tails:	Govt. Land (sq mts/hac.)		231 m² (available)			
		Forest Land (sq mts/hac.)	No			
2. Does the propos	sed su	b-project acti	vity result in demo	lition/removal of			
existing structur	res?						
Yes		✓	No				
If so, give the following	ng deta	ails:					
Number of public s	tructur	es/buildings	01 temporar	y shed			
 Number of common resources (such as drinking water/wells 	religio	•	-				
 Number of private s on private or public 		res (located	-				
3. Does the propos	sed pr	oject activity i	result in loss of cro	pps/trees?			
Yes			No	√			
4. Does the propos	sed Pr	oject activity	result in loss of dir	ect livelihood/			
employment?							
Yes			No	√			
5. Does the propo	sed a	ctivity result	in loss of commu	nity forest/pastures			
on which nearby residents/local population are dependent?							
Yes			No	V			
If yes, give the deta area to be lost (in acr							
•	posed	d Project a	ctivity affect sch	neduled tribe/caste			
communities?							

Part C (2): Result/Outcome of Social Screening Exercise

S.No.	Result/Outcome	Outcome
1.	Answer to all the questions is 'No' and only forest land is being acquired	NA
2.	Answer to any question is 'Yes' and the sub-project does not affect more than 200 people (i.e. either complete or partial loss of assets and/or livelihood)	No
3.	Answer to any question is 'Yes' and the sub-project affects more than 200 people (i.e. either complete or partial loss of assets and/or livelihood)	No

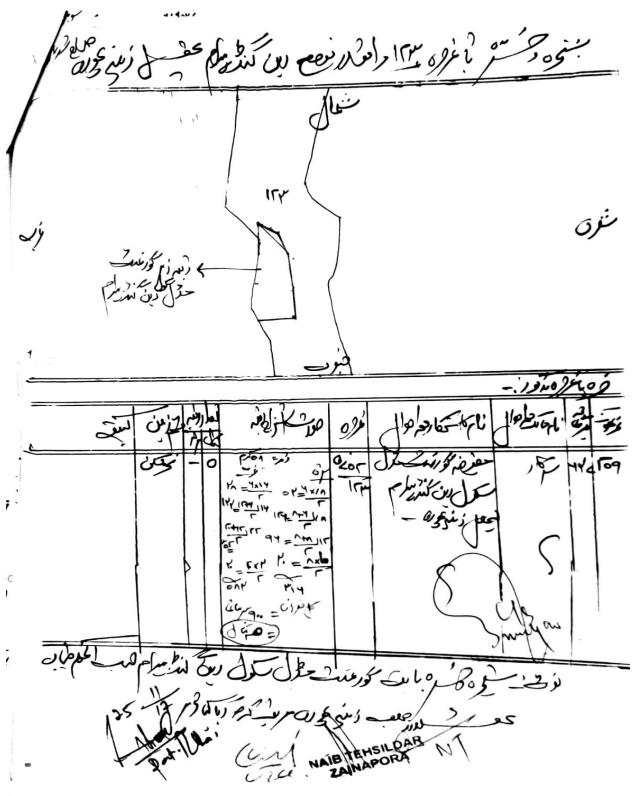
Outcome


The sub-project does not require land acquisition. Since the sub-project is proposed inside the existing school which is on the government land. Therefore, proposed sub-project does not likely to have significant environmental & social impact. There may be some short term inconvenience to Staff, students and local citizens due to construction but it will be for very short period if comparing with the long term benefits to the public. To address the same, ESMP will be implemented during construction.

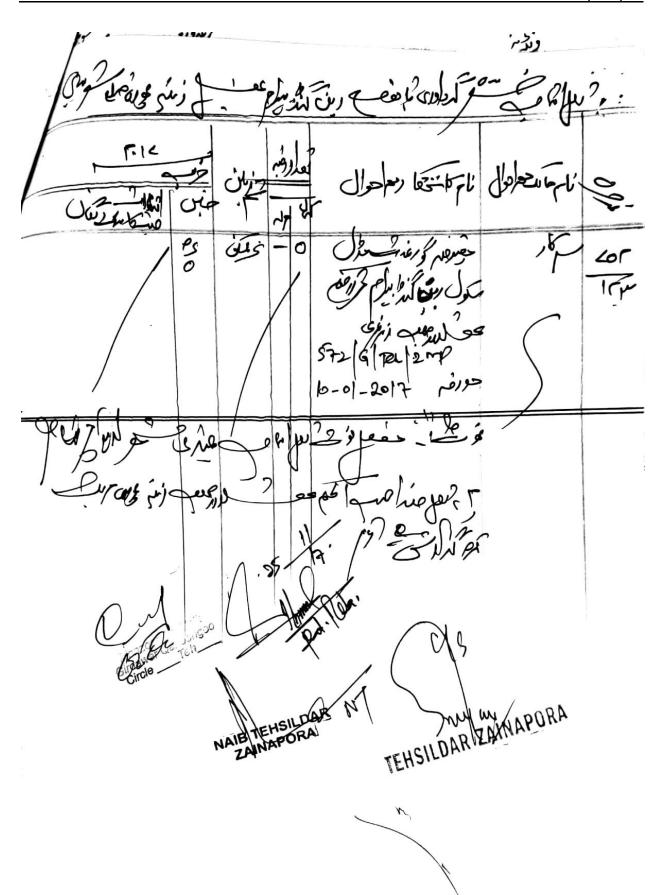
No detailed Social or Environmental impact assessment is required.

Only Statutory clearances and NOC's / PUC's for establishment/operation of stone crushers, generators, vehicles etc. shall be required to be obtained by the Contractor

Appendix-B: Revenue Record (in Urdu)







Revenue Record (in English)

GUPS, REBAN, SHOPIAN ENGLISH TRANSLATION COPY OF INTIKHABI JAMABANDI (REVENUE EXTRACTS) VILLAGEIESTATE PERAN GUND BEHRAM, TEHSIL SHOPIAN, DISTRICT SHOPIAN

•	(e	(2)	(4)	(.5.)	(6)	(7)	(8)	(3)	(40)	(***)	Words		
Chammed No.	Khaffa No	Name of Burn	Name of Owner with Details	Name of Cultivator with Details	Means of irrigation	Khasra Nos.	Total and a second	Tankery)	<u>}</u>	1	ż	3	Desiring
259	647	As per No 1	State	Under possession of State and cultivation of Ama son of Amir Lone resident of village 1K 10 M Aabi Third and Ama son of Ismail Ganaie resident of Village 15 marlas Banjin Qadeem and Qadir son of Aziz Malik resident of Village 15K 3M Banjin Qadeem under illegal occupation.	_	752/12	1K 10M 15K 18M 13K 5M		Aabi Third Banjn Qadeem	Constraints			
(上) (日)	/			Total Khewat.		Patch 21	32K 17M						

In Xhasra No. 752/123-min land measuring 5 kanals in terms of order of Tehsildar under No. 572/G/The/2NP dated 10 01 2017 is under occupation of Soverment Middle School Reban Gund Behram has been agreed.

measuring 5 kanals under Khasra No. 752/123-min on spot is under the possession of Government Middle School, Reban, Gund Behram The duplicate of Intikhab Jamabandi (revenue record) supra along with duplicate of Intikhab Khasra Girdawan and Shajra Khasra has been assessed as per the order accordingly.

Sd/- Patwari Halqa Reban, Gund Behram

Appendix-C: Public consultation (09.08.2018)

FACULTY/STUDENT/GENERAL INTERACTION/CONSULTATION ATTENDANCE SLIP

Date: 09/08/2018 venue: BMS Reban

	Venue: 1	oris Reban		
S. No.	Name With Profession	Designation/Stream	Address/Phone	Signature
01	Mr. Mond yousuf mit	Headmaster	RIO Chitragom 0002495264	
62	Mr. Mohod Maybool Malik	Teacher	Rle Reban 7006156295	
03	Mr. Nazir Ah. Troke	s Teacher	40 khajapara 9149558931	
0.4	Hr. Bashir Ah. Hajar	Teacher	R10 Pondros 9906504016	
05	Mr. Parvaiz Ah Sheh	Teacher	No Resan	
16	Mr. Showkat Husain	Teacher	No Reban	1
07	Mr. Mushter Ah. wag	y Teacher	9697066369 R10 Reban 7006506256	
00	Mr. Intigas Ahand	Teacher	Rgo Reban 95964788	
39	Mr. Mond IBLAG Low	physical Tead		
		/		
				X
i				
Y	,		/ /	/

Appendix-D Public consultation (02.07.2020)

Mnutes of the consultation meeting		00016
Subproject name: Construction of 02 Class room block with separate w	calyoom	so ch
Location Relign District Shopism at Cips, Relign - Shopian.		
Date 02/07/2020 Time 10:30 A.m. GUPS		

SI no.	Issues Raised/Discussed	Response of Participants	Remarks
1	need of this project	the facticipant's welcomed the decision of including the school under JTFRP	The NUB project will provide much needed infrantive use to students.
2	Social Paramter's .	The school is in possession of skanel land under khasya No. 15	2/123 "NO ISNOE Raised
3		agricultural or any activity taking plustin the school premises.	
*	Env-Parameters 1) Dust & Noine pollution 1) Solid wante & water Pollution	- The subproject have no in significant impacts on community. Member's showed satisfaction about implementation of ESMP alusing	"community Member's stressed on the timely completion of construction work."
Page	• Commence of Section	construction	

Public Consultation for JTFRP	. 4	CIDE
Subproject name: Conxtruction of Class room Slock with Deposale washroom	U	9013,
Location: Reban, District: Shoppian Reban, Shoppian.		
Date: 00 07 20 5 Time: 10 / 30 /		

Information of Participants

SI. No.	Name	Gender	Address	Occupation	Mobile number
1	M. Yagoob lone	male	Relsay, Shopias	Daives	نح أفرب لود
2	GH. Mohammed Org	1	-Do-	farmer	/
3	Eyaz Al. Pola	7-00-	<u> </u>	Busineaman	29 81
4	As Ranhid lown	-06-	Do -	Shopkooper	The state of the s
5	M. Aleem Klay		lehan	Employee.	Man Mu
6	Dli Moharmade	han -76-	-000	Bysinemman.	L'in I
7	Mostity Al.	-00-	- 00 -	Shopheeper.	300
8	Mudo six Al. Gav.	9 -00-	-00-	Businessman	1.1
9	Muod XI M. dea.	9			CK.

Appendix E: Consultation with Lambardar (02.07.2020)

	Consultation Jhelum Tawi Flood Recovery Project Government of J&K
	Date: 02/07/2020 Place: REBAH, SHOPIAH
Nan	ne of the subproject: Construction of 2 days rooms at Grove ups Reban
	ne of the PIU: Rand B - Subdivision Zamapora
Nan	ne of the Owner/Possessor/Occupant: GMS - Webaw Gender M
	sra no 752/03 Mm Type of Land Banjin Qadeem
Add	iress of the Owner/Possessor REBAH SHOPIAH
1.	As per Revenue record land occupant: Owner/Successor/Legal heir/ Legal Representative/ Nominee/Tenant/Occupant(Mark) > Lumberday representing community
2.	Do you know that Government of J&K Kashmir under "Jhelum Tawl Flood Recovery Project" proposed to construct a school building over the land under your occupancy?
	Yes/No
3.	What is the current usage of the land? Under School Passsersion with boundary wall from Sides No encumbrances of against large activity in place is your livelihood dependent on the land required for proposed construction?
	Yes/Nol
5.	Do you have any objection if PIU through PMU (JTFRP) under World Bank funding construct a school building over the land under your occupancy?
	Yes/no Name of Officer from Pin-ng neer Designation: Designation: Designation:
	Mobile number 4003262646 Mobile Number: 4003262646 Stamp:

Appendix F: Consultation Photographs (02.07.2020)



