Environment and Social Screening Report

October: 2020

Project ID: P154990

Construction of 2 Room Single Story Building at Govt. Primary School, Agahanzpora, Pulwama, Jammu and Kashmir

(Jhelum & Tawi Flood Recovery Project)

Prepared by PWD (R&B) Kashmir: Government of Jammu & Kashmir, for the World Bank.

Table of Contents

1.0	Introduction	5
1.1	1 Project Background	5
1.2	2 Project Development Objective	5
1.3	3 Sub-project Background	6
1.4	4 Sub-project Description	6
1.5	5 Objective of the Environmental and Social Screening	10
1.6	6 Methodology of Environment and Social Screening Study	10
2.0	Environment and Social Findings	10
	2.1 Environmental Issues	10
	2.2 Social Issues	11
	2.2.1 Issue of land Acquisition	11
	2.2.2 Issue of livelihood	12
	2.2.3 Environmental and social Management Plan	12
3.0	Public Consultation	12
Ар	opendix -A: Environment and Social Screening	14
Ар	opendix-B: Revenue Record (in Urdu)	21
Ар	opendix-C: NOC/Consent from Lambardar (25.06.2020)	24
Ар	opendix-D: Minutes of Meeting (Date: 25.6.2020)	26
Ар	opendix E: Public Consultation (Date: 08.09.2018)	28
Ар	opendix F: Community Resolution (22. 9.2020)	29
αA	opendix-G: Photographs (22.09.2020)	30

EXECUTIVE SUMMARY

The devastating floods of September 2014 had shown negative impact on the socio-economic aspects of the Union Territory of J&K and massive infrastructure damaged in Kashmir division. In response, a mission of the World Bank visited the Union Territory of J&K during February 1-6, 2015 in order to produce a rapid multi-sectoral assessment report of the damages and needs. The RDNA estimates the total damages and loss caused by floods at about INR 211,975 million (US\$ 3,550.45), most of it to housing, livelihoods, and roads and bridges, which combined represented more than 70% of the damages in terms of value. Public service infrastructure and equipment of hospitals and education centers were also severely damaged and are still not fully operational.

Based on the RDNA results and discussions with the GOJ&K, the "Jhelum and Tawi Flood Disaster Recovery Project (JTFRP)" will focus on restoring critical infrastructure using international best practice on resilient infrastructure. One of the sectors badly hit during the floods was education (school/college), the restorations of which have been included in the Component-1 of the World Bank investment. Under component-1, "Construction 02 rooms single story building with separate toilet block for boys and girls at Govt. Primary School, Agahanzpora", (Pulwama) has been proposed.

Sub-projects under "Jhelum and Tawi Flood Recovery Project" commonly known as JTFRP have a prior requirement of screening which is based on three categories; viz., nature of the project, size of the project and location of the project that is sensitive area criteria. The objective of Environment and social screening is to identify the potentially significant environmental/ social issues of the sub-project at an early stage for detailed Environmental and Social impacts.

Govt. Primary school, Agahanzpora, Pulwama, Jammu and Kashmir, India was also affected by the floods of 2014 due to its proximity to river Jehlum which flows 200 m away from the school. The only existing structure got severely damaged making it unsafe for undertaking academic or administrative works. Furthermore, due to non-availability of sufficient classrooms, the academic activities are held in corridors, lawn etc. As per revenue record the land over which the school building under JTFRP is proposed falls under khasra number 51 and is 'Shamilat Deh'. The total land under the possession of

existing school is 2 kanal¹ and 10 Marlas² i.e. 1261.62 m². The requirement for subproject is only 231 m².

Public consultations were undertaken during the site visits in the sub- project areas on 08-09-2018, 25-06-2020 and thereafter on 22-9-2020. Primary Stakeholders including teachers, students, community members, were informed about the proposed sub-project and their views were obtained.

Since the land as per revenue record is 'Shamilat Deh' i.e. common village land, and the Gram Panchayat is non-functional, an NOC was obtained from Lambardar (Nambardar)³ on 25.06.2020 for use of community land along with Minutes of meeting on same date. However, to bring more clarity and wider public outreach, another round of public consultation was held on September 22, 2020; the issue of 'Shamailat Deh' land and holding of Gram Sabha besides others discussed with the community. During the consultation, the community reiterated that the Panchayat is not functional, therefore, the NOC or any document provided by the Lambardar, under his seal and signature, are acceptable to them and community has no objection to the sub-project.

The screening study reveals that there are no significant social or environmental impacts of the proposed sub-project. The sub-project does not involve any kind of land acquisition or resettlement. Therefore, no further study needs to be undertaken.

-

¹ 01 kanal equals to 5440 sft or 505.392 m²

² 01 Marla equals to 270 sft

³ In revenue terminology, it means Village Headman. As per J&K Lambardai Act 1980: A person shall not be qualified to be elected or appointed as Lambardar, if the person is under 30 years of age; is an employee of the government or local body; is not tilling the land; is of unsound mind, is a person who has been convicted of any offence, is of bad character involving moral turpitude. Lambardar can be elected, appointed and nominated depends upon the circumstances. Major duties of Lambardar: A Lambardar shall report to the Tehsildar about all the encroachments on common lands including roads, grazing grounds or government lands and damage to the Government property such as electric transmission lines etc; assist in such a manner as the revenue officer, may from time to time direct in crop inspection mutation proceedings, survey, preparation of records or other revenue department business within the limits of constituency; report to the Tehsildar or any concerned officer about any extra-ordinary event of public importance

1.0 Introduction

1.1 Project Background

In September 2014, J&K experienced torrential monsoon rains in the region causing major flooding and landslides. The continuous spell of rains from September 2-6, 2014, caused Jhelum and Chenab Rivers as well as many other streams/tributaries to flow above the danger mark. The Jhelum River also breached its banks flooding many low-lying areas in Kashmir, including the capital. In many districts, the rainfall exceeded the normal by over 600%. Due to the unprecedented heavy rainfall the catchment areas particularly the low lying areas were flooded for more than two weeks. Some areas in Kashmir and in urban Srinagar stayed flooded for 28 days. Water levels were as high as 27 feet in many parts of Srinagar.

Based on the Rapid Damage Needs Assessment (RDNA) results, restoration works underway, and discussions with the GoJ&K, the project will focus on restoring critical infrastructure using international best practice on resilient infrastructure. Given the Union Territory of J&K's vulnerability to both floods and earthquakes, the infrastructure will be designed with upgraded resilient features, and will include contingency planning for future disaster events. Therefore, the project aims at both restoring essential services disrupted by the floods and improving the design standard and practices in the Union Territory of J&K to increase resilience.

1.2 Project Development Objective

The Project Development Objective (PDO) is to support the recovery and increase disaster resilience in targeted areas of the Union Territory of J&K, and increase the capacity of the Union Territory of J&K entities to respond promptly and effectively to an eligible crisis or emergency.

The project is comprised of the following seven components:

- I. Reconstruction and strengthening of critical infrastructure (US\$60 million)
- II. Reconstruction of roads and bridges (US\$80 million)
- III. Restoration of urban flood management infrastructure (US\$50 million)
- IV. Strengthening and restoration of livelihoods (US\$15 million)

- v. Strengthening disaster risk management capacity (US\$25 million)
- VI. Contingent Emergency Response (US\$0 million)
- VII. Implementation Support (US\$20 million)

1.3 Sub-project Background

The objective of this component of the "Jhelum and Tawi Flood Recovery Project" is to support the reconstruction/restoration of damaged public buildings, such as schools, higher education buildings, hospitals, fire stations, and selected block and district offices, and other important public buildings. It will include the restoration of partially damaged structures and the reconstruction of fully damaged structures, including equipment and furniture. The component will finance infrastructure and equipment damaged by the disaster, and improvements to current structures to increase resilience. Assessments will be carried out to determine the extent of structural integrity and retrofitting/reconstruction needs. For colleges/schools, the reconstruction will be focused on replacement of damaged buildings. The component will also finance the repair and reconstruction of damaged hospitals, higher education, fire station, and other public buildings, including the procurement of equipment/furniture, etc.

1.4 Sub-project Description

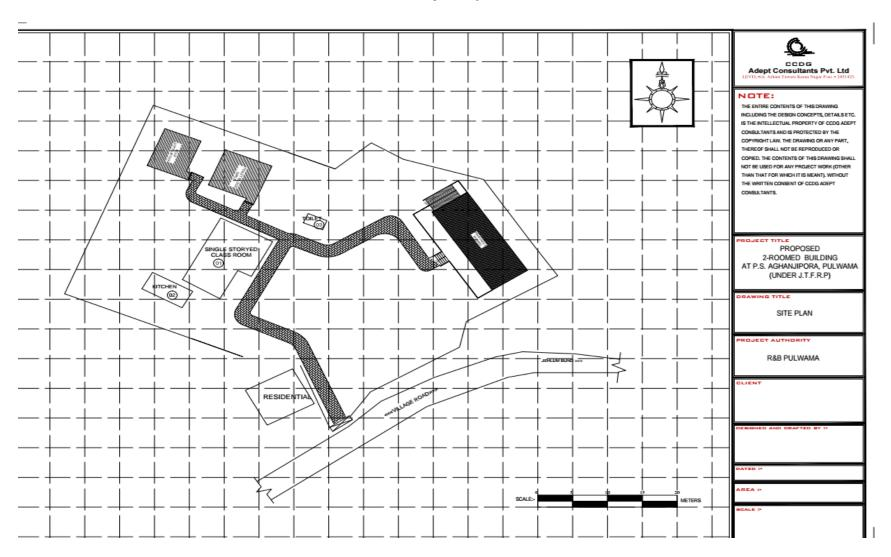
The sub-project is located between coordinates of 33° 55′ 23″N 75° 0′ 26″E. The school is situated in Aga-Hanzpora village 4 km from Awantipora town of Pulwama district. It is situated on the banks of river Jhelum. The existing infrastructure includes single storeyed flood damaged class room block having 02 class rooms and 01 office room and single storeyed flood damaged kitchen block. The class rooms have been partitioned by using ply sheets to accommodate students. Class rooms are shabby with prominent cracks on walls and plinth.

The proposed sub project "Construction 02 roomed single story building with separate toilet block for boys and girls at Govt. Primary school, Agahanzpora, Awantipora" is funded by World Bank. The Project Implementation Unit (PIU) for this sub-project will be Public Works (R&B) Department, (Kashmir) Govt. of Jammu & Kashmir.

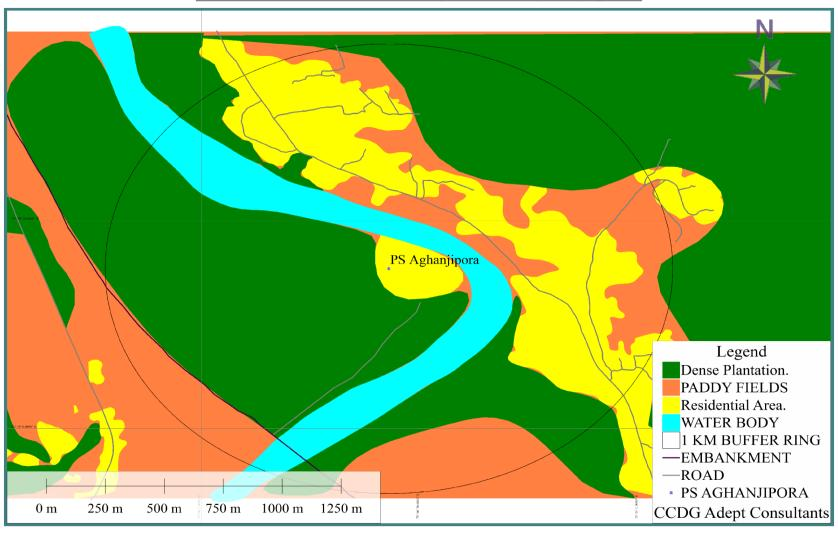
The classroom block will accommodate 02 classrooms. Besides separate washrooms

blocks will be constructed for student's convenience with multiple cubicles. The execution of this sub-project will result in effective academic activities. The design of these blocks has taken into consideration the seismicity of the region and other factors. Planning principles and design considerations have also been reviewed and incorporated into the site planning process whenever possible. The building shall rest on RCC Raft / Pile foundation with plinth beams as per design. RCC Frame structure has been proposed with non-load bearing panels of bricks/ hollow block(110 mm brick work and 200 mm hollow block) masonry in cement for the building. RCC slab shall be laid over and shall be provided with steel roof truss with colour coated CGI sheets in accordance with structural design. Wooden frames of designed section shall be provided for doors, Windows and glazed/panelled shutters wood or equivalent shall be provided in accordance with the approved architectural design. The wood work shall be painted / polished with paint of approved quality. The floor shall be of Kota/Terrazzo/ Vitrified Tiles/ Granite as per the norms freezed in CPWD cost index. All other areas including ceiling shall be cement plastered and finished with POP and emulsion paint of approved shade. The toilets shall be provided with concealed sanitary and plumbing pipes/fittings with the requisite fixtures, chinaware etc. in accordance with the approved specifications.

Lay out plan



Environmental Screening Of PS Aghanjipora



1.5 Objective of the Environmental and Social Screening

Subprojects under "Jhelum and Tawi Flood Recovery Project" commonly known as JTFRP have a prior requirement of screening which is based on three categories; viz., nature of the project, size of the project and location of the project that is sensitive area criteria. Based on this assessment, sub-projects with potentially significant environmental/ social issues are identified at an early stage for detailed Environmental/ Social impacts. Evaluate all the available information on environmental and social aspects as provided in the ESDS and assess, based on the level of expected environmental and social impacts including any field visits, whether the proposed subproject is classified in different categories as per World Bank guidelines.

1.6 Methodology of Environment and Social Screening Study

The environment and social screening for the subproject has been carried out at the site by making use of an Environment and Social Screening Checklist (Annexure–A) that contains the relevant questions for identification of anticipated environment and social impacts due to execution of the subproject.

2.0 Environment and Social Findings

2.1 Environmental Issues

The project is not anticipated to have adverse significant or irreversible negative environmental impacts neither during the construction phase, nor at operation phase. Impacts of the construction phase will be typical for all medium scale construction activities, short-term/ temporary and limited to the project site. The sub-project shall be executed by demolition of the remains of existing structure declared unsafe. No Impacts small, medium or large scale shall be encountered during the operation phase as the same comprises of academic activity only. There are no sensitive areas like specially protected areas or threatened or endangered endemic species in or near the project area.

2.2 Social Issues

2.2.1 Issue of land Acquisition

The sub-project shall be constructed on the available land inside the existing school premises. The proposed sub-project does not involve any land acquisition. However, revenue record revealed that the sub-project is proposed on the khasra no. 51 which is Shamlatdeh category land (Appendix B). The total land under khasra number 51 is 3942.094 m² out which 1263.48 m² is under the peaceful possession of school. The school premise is provided with fence and boundary wall from all sides and is free from any encroachments.

Since the land as per revenue record is 'Shamilat Deh' i.e. common village land, therefore, Gram Sabha (local body) was approached to obtain NOC for the use of community land for the sub-project. However, it was conveyed by the community and confirmed by the PIU as well, that holding of Gram Sabha is not feasible due to security concerns in Kashmir valley and the Gram Sabha is not functioning too. Therefore, Lambardar (Nambardar)⁴, of the village was approached to obtain NOC for the use of Shamilat Deh (Community) land. An NOC was issued by Lambardar on 25.06.2020 (Appendix C) along with minutes of meeting (Appendix D). In order to bring more clarity and for wider public outreach another round of consultation was conducted on September 22, 2020 with community members/villagers. During consultation, it was confirmed by the villagers that the Panchayat is not functional because last elections in their locality could not be held. They also substantiated during consultation that the NOC provided by the Lambardar, under his seal and signature, is acceptable to them and community does not have any objection to the sub-project. The minutes of meeting along with the signatures of the participants is attached as Annexure F.

_

⁴ In revenue terminology, it means Village Headman. As per J&K Lambardai Act 1980: A person shall not be qualified to be elected or appointed as Lambardar, if the person is under 30 years of age; is an employee of the government or local body; is not tilling the land; is of unsound mind, is a person who has been convicted of any offence, is of bad character involving moral turpitude. Lambardar can be elected, appointed and nominated depends upon the circumstances. Major duties of Lambardar: A Lambardar shall report to the Tehsildar about all the encroachments on common lands including roads, grazing grounds or government lands and damage to the Government property such as electric transmission lines etc; assist in such a manner as the revenue officer, may from time to time direct in crop inspection mutation proceedings, survey, preparation of records or other revenue department business within the limits of constituency; report to the Tehsildar or any concerned officer about any extra-ordinary event of public importance

2.2.2 Issue of livelihood

There is no adverse impact on the livelihood of anyone since the proposed sub-project is inside the premises of the existing school having proper boundary wall. No agricultural or any other activity associated with livelihood is being done on the proposed site which is inside the existing school.

2.2.3 Environmental and social Management Plan

A detailed Environmental and social Management Plan (ESMP) will be prepared which will provide specific actions deemed necessary to assist in mitigating the environmental and social impacts arising out of the execution of the sub-project. This will guide the environmentally-sound execution of the subproject, and ensure efficient lines of communication between the implementing agency, project management unit, and contractors. The ESMPs will form part of the bid document and to be reviewed during implementation. The ESMP will be included in the contractual clauses and will be made binding on the contracting firm.

3.0 Public Consultation

In compliance with the World Banks guidelines, meaningful public consultations were undertaken during the site visits in the sub- project areas on 08-09-2018 and 25-06-2020 and thereafter on 22.09.2020. During these consultations, stakeholders i.e. teachers, students, people from community, revenue officials who are directly or indirectly involved with the sub-project were informed about the proposed activities and their views were obtained (Appendix C, D, E & F).

During consultation on Sept. 22, 2020, villagers in the presence of Lambardar confirmed that they are aware that school building under JTFRP is proposed upon the 'Shamilat Deh' land. They also substantiated that existing school inside the premises which is now being reconstructed under JTFRP, was constructed in 1975 and since then there is no claim for the land. In the resolution they also confirmed that there is no agricultural activity and no private construction by anyone and land is free of encumbrance (the minutes of meeting and the resolution passed by the community is attached as Appendix-F). During consultation, the community reiterated that the Panchayat is not

functional and therefore, the NOC provided by the Lambardar, under his seal and signature, is acceptable to them and communities have no objection for the use of Community land for the school building.

Consultation

- Need and design of the sub-project.
- About project and its source of assistance, its implementation/execution etc.
- Potential social and environmental impacts during execution.
- Use of community land for the sub-project and objection if any from the community will be considered by the project and will be further discussed.
- Mechanism and operation of grievance redressal system

Outcome and suggestions

The following suggestions were received:

- Proper barricading of construction site during construction phase so that any untoward incident can be avoided in the school premises.
- Communities have no objection for the use of 'Shamilat Deh' for the sub-project.
- That mitigation measures should be effective during construction phase.
- That those activities which cause major disturbances should be executed before and after school timing so that academic activity should not be affected.

Therefore, based on the findings screening exercise, it can be said that the proposed sub-project does not have likely significant environmental and social impacts. Hence, no further, special study or detailed environmental impact assessment (EIA)/ Social impact assessment (SIA) needs to be undertaken.

PW (R&B) department as PIU/ implementing agency ensured that the requisite environmental mitigation measures shall be incorporated in ESMP and public consultation shall be a regular process during all stages of the sub-project to solve any issues arising out of the proposed works.

Appendix -A: Environment and Social Screening

Part A: General Information

Name of the sub-project	Construction of 2 Room Single Story Building at Govt. Primary school, Agahanzpora, (Pulwama) Jammu and Kashmir.							
2. Type of proposed activity (tick	olicable option and provide details)							
 Road 	X							
 Bridge 	X							
 Fire Station 	X	-						
Hospital/Health Facility	Х							
Educational Institute	✓	Govt. Primary school, Agahanzpora,						
Building for Livelihoods	Х							
Flood Infrastructure Related	Х							
Other Public Building	Х							
Any Other (Please Specify)	Х							
3. Location of the proposed sub-	project							
Name of the Region	ı	Kashmir (U.T of Jammu and Kashmir)						
Name of the District		Pulwama						
Name of the Block	Awantipora							
Name of the Settlement	Agahanzpora							
 Latitude 	33° 55′ 23″N							
 Longitude 	75° 0′ 26″E							
4a. Proposed Nature of Work (tick the applicable options)								

 Minor Repairs 	X
Major Repairs/Rehabilitation	X
Upgrading/Major Improvement	X
Expansion of the facility	Х
New Construction	✓
Any Other	X
4b. Size of the sub-project (15pprox area in sq. mt/hac or length in mt/km, as relevant)	195 sq.m class room block 36sq.m toilet block
5. Land Requirement (in hac./sq.mt.)	
Total Requirement	231 sq.m
✓ Private Land	Not required
Govt. Land	No required
Forest Land	Not required
Community land (Shamilat Deh)	231 m²
6. Implementing Agency Details (sub-	project level)
Name of the Department/Agency	PW(R&B) Deptt. Kashmir
Name of the contact person	Mr. Abdul Qayoom Kirmani
 Designation 	Superintending Engineer
 Contact Number 	9419951666
• E-mail Id	sernbcrp@gmail.com
7. Screening Exercise Details	
Date on which it was carried out	08-09-2018, 25.06.2020 and 22.9.2020
 Name of the Person 	Mr. Kaiser Rafiq
Contact Number	8713927709 / 7006382221
E-mail Id	rafiq.kaiser@yahoo.com

Part B (1): Environment Screening

Question	Yes	No	Details							
Is the sub-project located in whole or part within 1 km of the following environmentally sensitive areas?										
a. Biosphere Reserve		No								
b. National Park		No								
c. Wildlife/Bird Sanctuary		No								
d. Wildlife/Bird Reserve		No								
e. Important Bird Areas (IBAs)		No								
f. Habitat of migratory birds (outside protected areas)		No								
g. Breeding/Foraging/Migratory route of Wild Animals (outside protected areas)		No								
 h. Area with threatened/rare/ endangered fauna (outside protected areas) 		No								
 i. Area with threatened/rare/ endangered flora (outside protected areas) 		No								
j. Reserved/Protected Forest		No								
k. Other category of Forest		No								
ı. Wetland		No								
m. Natural Lakes		No								
n. Rivers/Streams	Yes		.Jehlum river flows 100m away from sub-project site							
o. Swamps/Mudflats		No								

	T T
p. Zoological Park	No
q. Botanical Garden	No
4. Is the sub-project located in following sensitive features?	whole or part within 500 mts. of any of the
a. World Heritage Sites	No
b. Archaeological monuments/ sites (under ASI's central/state list)	No
c. Historic Places/Monuments/ Buildings/Other Assets (not listed under ASI list but considered locally important or carry a sentimental value)	NO
d. Religious Places (regionally or locally important)	No
e. Reservoirs/Dams	No
f. Canals	No
g. Public Water Supply Areas from Rivers/Surface Water Bodies/Ground Water Sources	No
4. What is the High Flood Level in the sub-project area?	34.70 Guage in feets,115218 cusec discharge at Sangam. HFL of 07 feet from ground level recorded within school campus
5. Is any scheduled/protected tree like Chinar, Mulberry or Deodar likely to be affected/ cut due to the project?	No
6. Is the sub-project located in a landslide/heavy erosion prone area or affected by such a problem?	No

7. Is sub-project located in an area that faces water paucity or water quality issues?

Part	Part B (2) : Result/Outcome of Environmental Screening Exercise							
1.	Environment Impact Assessment Required	No						
2.	Environment Clearance Required	No						
3.	Forest land Clearance/Diversion Required	No						
4.	Tree Cutting Permission Required	No						
5.	ASI (Centre/State) Permission Required	No						
6.	Permission from ULB/Local Body/Department Required	Yes Permission for building construction will be required from Town Area Committee						
7.	Any other clearance/permission required	Yes Various Statutory clearances and NOC's / PUC's for establishment or operation of stone crushers, generators, vehicles etc shall be required to be obtained by the Contractor from the concerned authorities. Construction material will be procured only from permitted sites and licensed /authorized quarries/borrow sites.						

Part C (1): Social Screening

1. D	1. Does the sub-project activity require acquisition of land?							
	Ye	S		No	\checkmark			
Give	the	following	Private Land (sq mts	No				

details:	Govt. Land (sq m	ts/hac.)	No		
	Forest Land (sq m	nts/hac.)	No		
	Community Land	(Shamilat Deh)	231 m²		
2. Does the propos existing structur	• •	ivity result in demo	olition/removal of		
Yes		No	✓		
If so, give the following	ng details:				
Number of public st	tructures/buildings	NIL			
 Number of commor resources (such as drinking water/wells 	religious/cultural/	-			
 Number of private s on private or public 	•	-			
3. Does the propos	ed project activity	result in loss of cr	ops/trees?		
Yes		No	✓		
4. Does the propos employment?	ed Project activity	result in loss of di	rect livelihood/		
Yes		No	✓		
	sed activity result y residents/local po		inity forest/pastures ndent?		
Yes		No	✓		
If yes, give the detail area to be lost (in acr					
6. Does the pro communities?	posed Project a	ctivity affect sc	heduled tribe/caste		
Yes		No	✓		

Part C (2): Result/Outcome of Social Screening Exercise

S.No.	Result/Outcome	Outcome
1.	Answer to all the questions is 'No' and only forest land is being acquired	NA
2.	Answer to any question is 'Yes' and the sub-project does not affect more than 200 people (i.e. either complete or partial loss of assets and/or livelihood)	No
3.	Answer to any question is 'Yes' and the sub-project affects more than 200 people (i.e. either complete or partial loss of assets and/or livelihood)	No

Outcome


The sub-project requires use of community land which is already under the peaceful possession of school. An NOC regarding the use of this land was obtained from Lambardar. The community raised no objection for the use of community land and accepted and reiterated the NOC given by Lambardar.

The proposed sub-project will not have any adverse significant environmental & social impact. There may be some short term inconvenience to Staff, students and local citizens due to construction but it will be for very short period comparing with the long term benefits to the public. To address the same, ESMP will be implemented during construction to mitigate any such impacts.

No EIA and SIA are required for the subproject site. However, the subproject would require preparation of ESMP.

Only Statutory clearances and NOC's / PUC's for establishment/operation of stone crushers, generators, vehicles etc shall be required to be obtained by the Contractor.

Appendix-B: Revenue Record (in Urdu)



م انتخا ت جمعيدي المتحقيد مرتبه عال 2015 إلم وضع الوافي وقريرة لكان جومزاررماداكرتاب وسائل آبياشى نامالك مدا وال المراح علم - المراح علم المراح اء محمد نام کاشکار معا توال معضور کھی کی پروٹی

Revenue Record (in English)

ENGLISH TRANSLATION COPY OF INTIKHABI JAMABANDI (REVENUE EXTRACTS) VILLAGE/ESTATE AGHAZPORA, TEHSIL AWANTIPORA, DISTRICT PULWAMA

Tanta Com	(2)	1	E CONTRACTOR	A, IEHSIL AWAN	TIPOR	A, DISTE	RICT F	PULWA	AMA			-10	
	8	(3)	(4)	(5)	(6)	(7)	(8)	(9)	(10)	(11)	(12)	(13)
	Khatta	Name of	Name of Owner with Details	Name of Cultivator with Details	Means of Imgation	Nasra Nos.	otal area	Autable Lagan ax/Levy)	\$	of Mails	Mutati	ons Z	-
16	86	As	Shamilaat Deh (Village)	Pagantal Cala		ž	-	• E		ā	2	۶	٥
/		No.		Reserved Gahcharai		51	7K 16M	-	Banjri Qadeem	-			
			Total Khewat										
NOTE						Patch 2	102K 7M						

Out of Khasra No. 51 Gahcharai land measuring 2K 10M is under possession of Education Department since long till date existing on spot, in which One Primary School This revenue extracts is submitted as per the orders.

Sd/- Patwari Halqa Aghazpora

Sd/- Naib Tehsildar, Awantipora

on Dated 16-1-19

Appendix-C: NOC/Consent from Lambardar (25.06.2020)

	Consultation Jhelum Tawi Flood Recovery Project
	Government of J&K
	Date: 25/06/2020 Place: Afghanipora/
Nam	ne of the Subproject: Constaution of 2 class block at GPS, Aghangpors.
Nam	ne of the PIU: Res Department ne of the Owner/Possessor/Occupant: Bashix At Day (Representing community) Gender Male
	11 Dadem.
Knas	Azghanutora Bashir Al. Dar (Lambe
Add	Representing community
	ress of the Owner/Possessor Representing community As per Revenue record land occupant: Owner/Successor/Legal heir/ Legal Representative/Nominee/Tenant/Occupant(Mark) -> Lumberdar Representing comm
	Do you know that Government of J&K Kashmir under "Jhelum Tawi Flood Recovery Project" proposed to construct a school building over theland under your occupancy?
	V
)	what is the current usage of the land? Under school porcession free from any encryoachment and aggicultural activity.
3. \	What is the current usage of the land?
	agricultural activity
4. 1	ag floutural activity is your livelihood dependent on the land required for proposed construction?
	Yes/No
	Do you have any objection if PIU through PMU (JTFRP) under World Bank funding
5. [construct a school building over the land under your occupancy?
Y	res/no
	Assistant Executive Engine (PWD) (R&B) Sub Division Pampore, Kashmir and Assistant Executive Engine (PWD) (R&B) Sub Division (PWD) (R&B) (R&B
	(PWD) (R&B) Sub District
_	Pampore, Kashriffom PIU
S	
	Designation: Mobile number:
	Stamp:
6	5005 73855

Declaration

1, Lambardar Sarpanch Bashi'y Ah. Day (Name), Sarpanch Lambardar village Aghangi por	9
Panchyat Aghanzipaya R/O Aghanzipaya P/O Awantipa	49
TehsilAWantippira Pulmana of Jammu & Kashmir U.T., have no objection if	
Project Implementation Unit	
	l oc
Aghang. No. 7	
(sq. ft/sqm) $\frac{\sum \mathcal{K}_{i}}{\log M}$ which is shamlatdeh land as per revenue record and is inside the	
existing Scholl namely	

Boshie Ahmed Dar.

Appendix-D: Minutes of Meeting (Date: 25.6.2020)

Mnutes of the consultation meeting

Subproject name: Constauction of 2 class your block with Depetate washroom block Location Aghanzipora District Amandnay. at Govt Pry School, Aghanzipora, Awantipora, Date 25 Mil 2020 Time 1012

SI no.	Issues Raised/Discussed	Response of Destinium	
1	A	Response of Participants	Remarks
	Need of Ows-Project	The Porticipant's welcomed - the	
	v	appliation at including the null and	y " she sub-project
		JITKI THE OVEREUT WHICH	exters will provide onch
2	and planeral to		it meeded intrattrudure
1	and ownership and	the community is aware of the	, chippeles sof
1	Land ownership and Community Role.	fact that the school is an community	
	1.010	land (Reproved as	1
3		110000000000000000000000000000000000000	
		The state of the s	
		The avaliable land is under below !	m. contruction de complet es
		Porsesion with boundary wall from al	5. 220 27 17 17
4	<u> </u>	to be something wall from all	laider in wheduled time
		Les the test that the test of	a sologe while a sologe
	1	TOTAL TOTAL THE THE CONSTITUTION	
	e	cumunity hailed the decinion of un	. Infrartoucture is made
0	_	Run dia and and decision of hi	election available to atude di
LKY	Olect Carolla	king the new project.	4,00%
	Jes anthonor	People Pholonia	
	J.	mphasifed to compre	te \
age	TL	rely the sus project. People emphasized to complete construction in scheduled the	
		Touted the	me.

Signature Sheet (Date 25.06.2020)

Public Consultation for JTFRP	
Subproject name: Country Jammu & Kashmir	
Subproject name: Construction of 2 class your block with Location: Aghazifora District: Pulwama, block at Cout. fry. Date: 2506/2020 Time:	school, Aghanzhpora, fuluma

Information of Participants

0:			ormation of ranticipant			
SI. No.	Name	Gender	Address	Occupation	Mobile number	
1	Bashir Al. Das	male	Aghanzi pora Augali	ma Lambardar	Bashir	1208573003
3	Menter Almas	Male	-00-	Jeaches	2-, 99	06244B05
4	Mr-Rameoh	Male	- 20 -	Jeacher	James 96	22217853.
5	Ab-Khalig Du Shahaen	^ .	-00-	farmer.	1506	<u>&</u>
0	M'Ismail Da	temale e Male	-00-	Cuplozee	~	14941273
1	Ab Hamid Mal		- 00 -	Bushen man	1 2 2 1 2 2 2 1 2 2 2 1 1 2 2 2 1 1 2 2 2 1 1 1 2 2 2 1 1 1 1 2	>
9	Afroza	femal	-Do-	Teeacher	Oly 9	622445343

1 | Page

Appendix E: Public Consultation (Date: 08.09.2018)

			5		-
	FACULTY/STUDENT/GENER	BALINTERACTION/CONSU	E LTATION ATTENDANC	ESLIP	
Sub D.	roject Name: Construction at 15th a 100/09/2010 Venue:	of a volumed class	From block &	toilet black	اسا
Sub-Fr	ofect Name: Construction	ngipova.			
Date:	08/09/2010 Venue:	CIPS, Aghandipo	(4)		
S. No.	Name With Profession	Designation/Stream	lress/Phone	Signature	
81	Shaljeeyahan	Leacher	9149411774	J.	•
Or.	Mr Mushtag.	Teacher.	990654480	Mus Va	1
03	Mr Ramesh	Teacher	9622217833		
04	Man A roopa	Teacher	9622445342	s Au	
00.	G. M. Mohmmad Bhad.	Businen may.	Agalin 7 POYG	(KX	
D6.	M. SoHan Sheiken	Businessman.	- no -	Sultan	
Fa	GH. Padir Shelkh	- bo -	- Do -	for.	-
. 80	Mtr. fathoma.	House wife	_ Do _		
09.	ntr. Hajeeva	_ Do ~	- Do -	73/	
)			
			Manage		
			(made)		
			200		

Appendix F: Community Resolution (22. 9.2020)

Community Resolution

- The school building is proposed upon the ShamilatDeh (Common/Village Land) Category
 of land under Khasra number 51, inside the existing school, having proper boundary wall
 and fenced from all side. The school has possession of O2kanal 10 Marlas of land.
- The school inside which this school building is proposed was constructed in the
 year......Since then there is no claim for the land/compensation from any
 quarter.
- There is no agricultural or any otheractivity inside school premises. Besides, there is no construction by any private party and land is free from encumbrance.
- The Panchayat (Local body) is not functional, therefore, NOC and other documents signed and provided by the Lambardar to JTFRP are acceptable to the community and we have no objection to the sub-project.

Name

Signature

Mobile number

7889957985

2. Ab. Harri'd All All Harried dak

626692325

3. Ab. Rehman Day

4. Mohammad Bultan Day

5. Bashir Almold Dae BASHIR 9797990286

5. Shahi dul. 95lor. Mahid. 7780936409

TAVID Ahmad.

TAVID 406623868

7. Groze Maund.

8 Mr. Bashir Un. Dar

9. Gh. Ovabi But landoutedly honzpova)

Appendix-G: Photographs (22.09.2020)





