Abbreviated Resettlement Action Plan (ARAP)

January: 2023

Project ID: P154990

Jhelum Tawi Flood Recovery Project

Design and Construction of 1x110 meter Span Semi Arch SegmentalThrough Type Steel Trussed Girder Bridge OverRiver Sindh at Wayil in District Ganderbal, J&K

Prepared by: PIU PWD (R&B) Kahsmir

Exec	cutive S	Summary	i
1.	INTR	ODUCTION AND METHODOLOGY	1
	1.1	Background	1
	1.2	Sub-Project Background	2
	1.3	Need For ARAP	3
	1.4	Objective of Study	4
	1.5	Approach and Methodology	4
	1.6	Organisation of The Report	5
2.	EVAI	LUATION OF SOCIAL IMPACTS	6
	2.1	Introduction	6
	2.2	Impact on Land	6
	2.3	Affected Households Due To The Sub-Project	6
	2.3.1	Impact on Structures	7
	2.3.2	Impact on Livelihood	7
	2.4	Socio-Economic Profile of the Affected Households/Families	8
	2.4.1	Religious Groups And Social Category of PAF	8
	2.4.2	Vulnerable Groups	8
	2.4.3	Occupational Pattern	9
	2.4.4	Income Level of The PAF	9
3.	REG	ULATORY FRAMEWORK AND ENTITLEMENT MATRIX	10
	3.1	Introduction	10
	3.2	Applicable World Bank Safeguard and J&K Land Acquisition Policies	10
	3.3	Mode of Land Acquisition	12
	3.4	Procedure of Land Acquisition	12
	3.5	Status of Land Acquisition	14
	3.6	Valuation of Land/Structure/Asset	14
	3.7	Entitlement Framework	14
4.	STA	KEHOLDER'S CONSULTATION	18
	4.1	Introduction	18
	4.1.1	Stakeholder's Consultation	18
	4.1.3	Public Consultation (19.11.2022 to 23.11.2022)	21
	4.2	Disclosure of Project Information	23
5.	INST	TITUTIONAL ARRANGEMENTS FOR ARAP IMPLEMENTATION	24

5.2 Implementation Arrangement	24
	24
5.3 Training Skill and Capacity Building	25
6. GRIEVANCE REDRESSAL MECHANISM	27
6.1 Introduction	27
6.2 Composition And Functions Of GRC	
6.3 Procedure of Grievance Redressal	
6.4 Approach to GRC	
6.5 Legal Options to PAPS	
7. ESTIMATED COST AND R&R BUDGET	32
7.1 Introduction	32
7.2 Cost of Land	32
7.3 Cost of Crop loss	32
7.4 R&R Assistance	33
7.5 Total R&R Budget	33
8. IMPLEMENTATION SCHEDULE	35
8.1 Implementation Schedule	35
9. MONITORING AND EVALUATION	
9.1 Introduction	41
9.2 Internal Monitoring	41
9.3 Methodology For Monitoring:	
9.4 External Monitoring	43
LIST OF TABLES	
Table 1: Details of land requirements0	6
Table 2: Legal and Regulatory Framework10	0
Table 3 : Entitlement Matrix16	
Table 4: Community Consultation Summary	
Table 5: Institutional Roles and Responsibilities	
Table 6: Institutional Development Plan	
Table 8: Estimated Cost of the Crops	
Table 9: Estimated Cost of the Crops	
Table 10: Implementation Schedule	
1	
Table 11: Status of ARAP Implementation	2
Table 11: Status of ARAP Implementation	
Table 11: Status of ARAP Implementation	

LIST OF ANNEXURES

Annexure-I: Location of the subproject bridge

Annexure-II: Ownership title of the land

Annexure-III: Census Survey and Socio-Economic Questionnaire

Annexure-IV: Land Acquisition Notification
Annexure-V: Socioeconomic detail of PAFs

Annexure-VI: Summary of Resettlement Impacts

Annexure-VII: Jammu and Kashmir Land Acquisition Act 1990

Annexure-VIII(A) Minutes of the First PNC Meeting
Annexure-VIII(B) Minutes of the Second PNC Meeting

Annexure-IX Notification of DC Ganderbal for land value/stamp duty rates (2020)

Annexure-X List of participants in community consultation at the bridge site

Annexure-XI Photographs of Public consultations

Annexure-XII Public consultation (19.11.2022 to 23.11.2022)

Annexure-XIII Cost estimate of agricultural produce

Annexure-XIV Micro Plan for for PAFs

Annexure- XV Compensation Payment Details

Annexure-XVI Court Case of Zahoor Ahmad Khan

Annexure-XVI Notices served to Zahoor Ahmad Khan and others

APD Additional Project Director

AEE Assistant Executive Engineer

ARAP Abbreviated Resettlement Action Plan

BP Bank's Policies

BPL Below Poverty Line
BSR Basic Schedule Rates
EE Executive Engineer

DEA Department of Economic Affairs

DPD Deputy Project Director

DSC Design and Supervision Consultant
GoJ&K Government of Jammu & Kashmir
GRC Grievance Redress Committee

HR Human Resource

MD Indian Meteorological Department ISA Independent Safeguard Audit

JE Junior Engineer

J&K Jammu and Kashmir

JTFRP Jhelum and Tawi Flood Recovery Project

LAA Land Acquisition Act
LAO Land Acquisition Officer

LGC Local Grievance Committee

M&E Monitoring and Evaluation

NOC No Objection Certificate

NGO Non-Governmental Organization

O & M Operation and Maintenance

OBC Other Backward Class
OP Operational Policies

PAPs Project Affected Persons

PD Project Director

PDD Power Development Department

PAFs Project Affected Families
PIU Project Implementation Units
PMU Project Management Units
PSC Project Steering Committee
PWD Public Works Department

PW (R&B) Public Works (Road & Bridges)

RAP Resettlement Action Plan

RDNA Rapid Damage and Needs Assessment

R&R Resettlement and Rehabilitation

R&RD Relief and Rehabilitation Department

SC Scheduled Caste

SDA Srinagar Development Authority
SDS Social Development Specialist
SIA Social Impact Assessment
SE Superintendent Engineer
SSO Social Safeguard Officer

ST Scheduled Tribes

WB World Bank

EXECUTIVE SUMMARY

- 1. In September 2014, the northern region of India experienced torrential monsoon rains causing major flooding and landslides. The continuous spell of rains from 2nd to 4thSeptember 2014, caused Jhelum and Chenab rivers as well as many other streams/tributaries to flow above the danger mark. The Jhelum river also breached its banks, flooded many low-lying areas in Anantnag, Srinagar, and adjoining districts. Due to the unprecedented heavy rainfall the catchment areas particularly, the low-lying were flooded for more than two weeks. Some urban areas in Srinagar stayed flooded for about 28 days.
- 2. In connection to this devastating flood, a mission of the World Bank visited the Union Territory of J&K (erstwhile state) during February 1-6, 2015 on request of Government of India to review and assess the damages to produce a rapid multi-sectoral assessment report of the damages and needs. The Rapid Damage and Needs Analysis (RDNA) estimated the total damages and losses caused by floods at about INR 2 11,975 million (US\$ 3,550.45), most of it to housing, livelihoods, and roads and bridges, which combined represent more than 70% of the damages in terms of value.
- 3. Component 2 of the "Jhelum and Tawi Flood Recovery Project" is 'Reconstruction of Roads and Bridges'. The objective of this component is to restore and improve the connectivity disrupted due to the disaster through the reconstruction of damaged roads and bridges. The project will finance the restoration and improvement of about 40 damaged bridges, designed to be seismic resilient (per the guidelines of the Bureau of Indian Standards) and with regard to topography and hydrology (per the guidelines of the Indian Roads Congress, the Ministry of Road Transport and Highways), and projected demographic changes. On the basis of flood damages incurred during September 2014 floods and history of submergence, 5 bridges in Kashmir region under were identified under Engineering, Procurement and Construction (EPC) mode for construction.
- 4. One of the sub-project identified under component 2 of the JTFRP is "Design & Construction of 1x110 meter Span Semi Arch Segmental Steel Trussed Girder Bridge over River Sindh at Wayil in district Ganderbal, J&K. Public Works Department (Roads and Buildings) Kashmir is the Project Implementation Unit for this sub-project.
- 5. This Abbreviated Resettlement Action Plan is based on the Resettlement Policy Framework which is consistent with the World Bank's Social Safeguard Policies, applicable national laws and laws of the Union Territory of J&K. The ARAP has been prepared on the basis of detailed engineering design and Detailed Project Report (DPR).
- 6. It is envisaged that as per technical design, it involves the acquisition of land measuring

i

about 6262 m^2 (Private land = 2220 m^2 and Govt. Land = 4042 m^2) i.e. 0.6262 hactre for construction of approach roads of the bridge.

- 7. The execution of the subproject do not have impact on the residential structures, CPRs, or on any religious structure. Out of 16 land parcels, 04 land parcels are used for paddy cultivation, which are on the right side approach road of the bridge. There is no significant loss of livelihood as these affected families losing their cultivable land and crops are not totally dependent on these lands for their income. There is no commercial structure like shop or kiosk falling under the alignment of the sub-project, therefore it do not trigger any livelihood loss. However, due to bridge elevation, possibity of access restriction to one hollow brick manufacturing unit and one stone crusher namely M/S Allied Stone Crusher on the right approach of the bridge has been envisaged. But, provision of access for all of these has been taken care of while preparing the design of the bridge. The access road is facilitate these units and others with a better facility as compared to the existing GSB road which is already in dilapidated condition.
- 8. The census and socioeconomic survey of the project affected families along with the public consultations of various stakeholders were conducted as per the requirement of the ESFM of the project during the preparation of ARAP. The cut-off date for the census survey is 20th June 2020. Fresh round of consultations were conducted with PAPs from 19.11.2022 to 23.11.2022 in order to further ensure that no unanticipated impact is going with out record.
- 9. The sub-project will impact 17 families comprising of 71 PAPs (excluding details of 1 landholder whose residential details were not available and thus could not be consulted during the census survey). The revenue record and joint verification done by PIU and revenue authorities confirmed that these 17 households are legal owners of the land identified for construction of approach road from both ends of the bridge. All the compensation and assistance will be provided before taking legal possession of the land. During consultations, all the PAHs expressed their willingness to sell their land for the public good against satisfactory compensation through private negotiation
- 10. The entitlement matrix is based on the agreed Resettlement Policy Framework prepared for this project. The Project Implementation Unit i.e. PWD (R&B) Kashmir will bear the cost of land required to be procured for the subproject. Adequate provisions have been made in the ARAP to cover the losses caused as a result of permanent land acquisition under the project.
- 11. R&R budget has been worked out for the sub-project based on impacts identified during the census survey and rates of land provided by the district administration and agreed upon by the landowners. The resettlement cost estimate for the sub-project includes the cost of land purchase/ acquisition, support cost for ARAP implementation, monitoring, evaluation, and contingency provision amounting to 10% of the total cost. The Government of Union territory will

be responsible for releasing the funds for resettlement on time. The total resettlement cost for the subproject is INR 1,41,12,778/- (Rs. One Crore Forty one Lacs Twelve Thousand Seven Hundred and Seventy eight only).

12. All provisions of reporting, monitoring, and evaluations are detailed out in the ARAP along with SMP, implementation schedule, institutional arrangements, and grievance redressal mechanism. External Monitoring will be the responsibility of the Technical Assistance and Quality Assurance Consultant (TAQAC).

1. INTRODUCTION AND METHODOLOGY

1.1 Background

- 1. A catastrophic deluge of September 2014 shows negative impact on the socio-economic aspects of the Union Territory of J&K (erstwhile state) and massive infrastructure damaged across the Union Territory of J&K (erstwhile state). The continuous spell of rains from 2nd to 4thSeptember 2014, caused Jhelum and Chenab Rivers as well as many other streams/tributaries to flow above the danger mark. The Jhelum River also breached its banks, flooded many low-lying areas in Anantnag, Srinagar, and adjoining districts. In many districts, the rainfall exceeded the normal by over 600 percent.
- 2. Due to the unprecedented heavy rainfall the catchment areas particularly the low lying was flooded for more than two weeks. Some urban areas in Srinagar stayed flooded for 28 days. Water levels were as high as 27 feet in many parts of Srinagar. The main tributaries of river Jhelum vis-à-vis Brengi nallah, Vishav nallah, Lider nallah and Sandran nallah started overflowing due to the heavy rainfall causing water levels in the Jhelum river to rise. Subsequently, the discharge of the river Suran was 200 thousand cusecs as against an average of 50 thousand cusecs. With the excessive discharge of water, the river Suran affected the basin areas and also took a different course at various locations causing damages to the surrounding villages in the catchment area. Water levels also increased in the rivers of Chenab and Tawi, both of which were flowing above normal levels. Due to the rivers overflowing nearly 20 districts were impacted.
- 3. A joint team led by the Department of Economic Affairs (DEA), Government of India, with representation from the World Bank visited Srinagar on October 21, 2014. Subsequently, a request from Gol was received on 5thJanuary 2015 by the WB to field a Rapid Damage and Needs Assessment (RDNA) Mission. In response, a mission of the World Bank visited the affected districts from February 1st to 6th, 2015 to produce a rapid multi-sectoral assessment report of the damages and needs. The RDNA estimates the total damages and loss caused by floods at about INR 211,975 million (equivalent US\$3,550.45), most of it to housing, livelihoods, and roads and bridges, which combined represent more than 70 percent of the damages in terms of value. Public service infrastructure and equipment of hospitals and education centers were also severely damaged and were not fully operational.
- 4. Based on the RDNA results, restoration works underway, and discussions with the GoJ&K, the project will focus on restoring critical infrastructure using international best practices on resilient infrastructure. Given the state's vulnerability to both floods and earthquakes, the infrastructure will be designed with upgraded resilient features and will include contingency planning for future disaster events. Therefore, the project aims at both

restoring essential services disrupted by the floods and improving the design standard and practices in the state to increase resilience.

- 5. The project is comprised of the following seven components:
- (i) Reconstruction and strengthening of critical infrastructure (US\$60 million);
- (ii) Reconstruction of roads and bridges (US\$80 million);
- (iii) Restoration of urban flood management infrastructure (US\$50 million);
- (iv) Restoration and strengthening of livelihoods (US\$15 million);
- (v) Strengthening disaster risk management capacity (US\$25 million);
- (vi) Contingent Emergency Response (US\$0 million); and
- (vii) Implementation Support (US\$20 million).
- 6. Component 2 of the "Jhelum and Tawi Flood Recovery Project" is 'Reconstruction of Roads and Bridges'. The objective of this component is to restore and improve the connectivity disrupted due to the disaster through the reconstruction of damaged roads and bridges. The infrastructure will be designed to withstand earthquake and flood forces as per the latest official design guidelines. Construction of 5 bridges in Kashmir Region under Engineering, Procurement and Construction (EPC) mode contract have been selected based on the flood damages incurred during September 2014 floods and history of submergence.

1.2. Sub-Project Description

- 7. One of the bridge subprojects under component 2 'Reconstruction of Roads and Bridges' is "Design & Construction of 1x110 meter Span Semi Arch Segmental Steel Trussed Girder Bridge over River Sindh at Wayil in District Ganderbal, J&K. The PIU for sub-project is the PWD (R&B) Kashmir.
- 8. The Wayil bridge is of a double-span high-level bridge of 110 meters on River Sindh in Ganderbal District of J&K. The bridge has a span configuration of 1x110 meters with semi arch steel trussed girder superstructure with 230 mm thick RCC deck slab and footpath. The bridge has a clear carriageway of 7.50 meters and a provision of a 1.5 m wide Footpath on both sides of the bridge.
- 9. The project is located at Wayil Village in District Ganderbal. The project lies between the Latitudes of 34°16'30.00"N and the Longitude of 74°48'27.83"E. The proposed bridge is 7.6 Km towards N-W from District headquarters Ganderbal and 20.56 Km from State capital Srinagar. The location and GIS map of the subproject site is annexed as **Annexure-I**.
- 10. Construction of a motorable bridge will benefit the local communities by way of direct connectivity with different villages, the district headquarter, and more importantly connectivity with the Srinagar-Leh (Ladakh) National Highway and annual Amarnath Pilgrimage. The

affected areas will benefit from the restored access to the markets thereby increasing the economic growth in these areas and timely access to health and education services. Therefore, the project will have a positive long-term impact on the state's economy and the living standards of the local population. The project is being funded by World Bank under emergency loan assistance modality and thus, the World Bank safeguard policies OP 4.12 Involuntary Resettlement and OP 4.10 Indigenous People will be applicable for the project wherever it gets triggered.

1.3. Need for Abbreviated Resettlement Action Plan (ARAP)

- 11. A Social Screening study of the subproject was conducted, following the procedure as provided in Environment and Social Management Framework (ESMF), to understand the social impacts of the project. The subproject as per technical design involves acquisition of 6262 m² of land which include 2220 m² of private land and 4042 m² of Govt. land. The ownership of the required land has been verified jointly by PIU and concerned revenue department and details are annexed as **Annexure-II**.
- 12. The sub-project do not have any impact on any residential, commercial or religious structures, however, it impact 16 land parcels belonging to 17 families. Out of 16 land parcels, 4 land parcels are used for paddy cultivation, which are on the right side approach road of the bridge. There is no significant loss of livelihood as these affected families losing their cultivable land and crops and these families are not totally dependent on these lands for their livelihood/income, No Community Property Resources will be impacted due to execution of the sub-project. However, due to bridge elevation, there will be impact on access to one hollow brick manufacturing unit and one stone crusher namely M/S Allied Stone Crusher on the right approach of the bridge. While designing the bridge adequate care has been given for providing all weather access to these unit. Details of the proposed access route is provided in Figure 1.

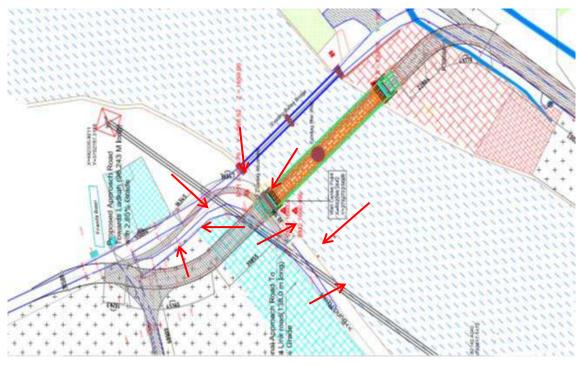


Figure 1: Schematic layout plan (red arrows) showing the proposed "Safe Access Route" for the Stone Crusher Unit and Hallow Concrete Brick Unit

13. Thus, this Abbreviated Resettlement Action Plan (ARAP) has been prepared tomanage the adverse social impact for the subproject bridge.

1.4. The objective of the study

- 13. Following are the objectives of the study conducted:
 - to assess the extent of asset loss and undertake the census of the project affected people.
 - to conduct stakeholders' consultation and suggest mitigation measures taking into consideration the feedback received in consultations.
 - to outline the entitlements for the affected persons for payment of compensation and assistance for establishing their livelihoods.
 - to develop an Abbreviated Resettlement Action Plan (ARAP) in consultation with the affected people and project authorities.

1.5. Approach and Methodology

14. This report is largely based on primary data collected during the field survey and is well supported by a review of available secondary data for the preparation of baseline information. The field research included a census survey of the Project Affected Persons (PAPs) and properties. Public consultation meetings were also conducted with various stakeholders including affected people, government line agencies, implementing agencies, etc.

- 15. A Census of the affected households was conducted in June 2020. Sub-project-specific Census and Socio-Economic survey (**Annexure-III**) were administered to assess the potential adverse social impacts with the objectives to manage the social aspect of the sub-project.
- 16. The cut-off date is the date disclosed as the deadline for entitlement eligibility. Up to and including that date, assets in the Project Impact Area (PIA) are eligible for entitlement compensation. Persons who encroach on the area after the cut-off date will not be entitled to get compensation or any other form of resettlement assistance. Normally, this cut-off date is the date of the beginning of the census survey. For this sub-project, the start date of the census survey has been considered as the cut-off date. The census of the project affected families was started on 20th June 2020 which is being considered as the cut-off date for this subproject.

1.6. Structure of the Report

17. The ARAP requirement is to assess and analyze the impact on the properties, people, and key stakeholders. It also requires the identification of broad categories of affected properties and project-affected people including assessment of beneficial and adverse social impacts. To meet the above requirement, this report has been organized in the following Chapters:

Chapter 1: Introduction and Methodology

Chapter 2: Evaluation of Social Impacts

Chapter 3: Stakeholder Consultation

Chapter 4: Regulatory Framework and Entitlement Matrix

Chapter 5: Institutional Arrangements for ARAP Implementation

Chapter 6: Grievance Redress Mechanism

Chapter 7: Estimated Costs and R&R Budget

Chapter 8: Implementation Schedule

Chapter 9: Monitoring and Evaluation

2. EVALUATION OF SOCIAL IMPACTS

2.1. Introduction

18. The proposed bridge construction will provide all weather through out year connectivity between between Srinagar and Leh-Ladakh. It will connect several villages like Wayil, Manigam, Malapora, Arch, Ganderbal, Wussan, Drag Tanga, Palang, Kangan, etc., and will link these areas with National Highway and District head-quarter at Ganderbal. Moreover, the area isa tourist hub that has important tourist destinations like Sonamarg which falls on the same highway in the district. To know the extent of the impact, a Census and Socio-Economic survey was conducted in June 2020 for the subproject.

2.2. Impact on land

19. The subproject as per technical design involves the acquisition of land measuring about 6262 m^2 (Private land = 2220 m^2 and Govt. land = 4042 m^2) i.e 0.6262 ha, for the construction of approach roads from both ends of the bridge. Due to land acquistion, 16 land parcels will be affected. The detail of total land requirement is given in Table 1.

Table 1: Details of land requirements

SI. No.	Location	Ownership Status	Total Area required		
			(in m²)	(in hectare)	
1.	Left Approach	Private	1003	0.1003	
		Government	1290	0.129	
2.	Right Approach	Private	1217	0.1217	
		Government	2752	0.2752	
	Total	6262	0.6262		

Source: Land survey, June 2020 and revenue records

20. The first notice for the acquisition of land under Section 4 (I) of the J&K Land Acquisition Act 1990 was issued by the Deputy Commissioner/Collector Land Acquisition vide No. DCG/LAS/19/190-200 dated 13-06-2019 and a corrigendum was issued vide notification No. DCG/LAS/20/F-28/2726-33 dated 26-11-2020 (copy attached as **Annexure-IV**). The owners will be compensated on account of the loss of land. The land is acquired/ procured as per the provisions of the State Land Acquisition Act 1990; through private negotiation with the owners.

2.3. Affected Households due to the Sub-project

21. Census has been conducted to record the impacts due to land procurement/acquisition and assessing the socio-economic status of the Project Affected Persons (PAPs). As per the

Census, 17 households will lose privately owned land parcels due to sub-project execution. No impact was envisaged on any type of structure either commercial, residential or religious. The Census details of all the project affected households except one HH (Khasra number 486) have been collected. JTFRP, during follow-up consultations from 19.11.2022 to 23.11.2022, attempted to hold consultation with owner of khasra number 486 but could not consult him as the owner was outside UT. The information collected for 16 households during census survey (excluding information of 1 landholder of plot no. 486) have been detailed in the following sections. The socio-economic detail of all PAHs (excluding 01)is attached as **Annexure-V**.

22. The verification done by PIU and concerned revenue authorities revealed that all the land owners are titlelholders i.e. legal owners of the land identified for acquisition through private negotiation. The revenue record and other related documents have been prepared by the concerned Revenue department.

2.3.1. Impact on Structures

23. As per the Census, there is no impact on structures either commercial, residential or religious and land identified for acquisition is open vacant land. Further, there is no impact on CPRs.

2.3.2. Impact on Livelihood

- 24. The sub-project execution do not have any significant impact on the livelihoods of affected families. Out of 16 HHs (excluding Khasra number 486) only 4 are doing agriculture, 07 are businessman, and 05 are in service (including one who approached to High Court for livelihood loss). Monthly average income of 04 HHs, doing agriculture is Rs 16,250/-. The summary of resettlement impacts is provided in Annexure-VI. Out of total 16 land parcels, 04 land parcels measuring 1055 m² on the right side approach are used for paddy cultivation. It was confirmed during census survey that these affected families losing their cultivable land and crops are not dependent on these lands for their income. However, due to bridge elevation, there will be impact on access of one hollow brick manufacturing unit and one stone crusher namely M/S Allied Stone Crusher on the right approach of the bridge. But, provision of providing alternate access routes to these manufacturing units has been made and is part of Social Management Plan (SMP) prepared to address any temporary impacts due to project execution. This will be ensured and monitored through SMP implementation reporting. The alternate access road will facilitate these units and others with a better facility in comparison to the existing GSB road which is in dilapidated condition.
- 25. During execution one PAP (Zahoor Ahmad Khan) claimed that due to sub-project execution his family has suffered income loss and is not satisfied with the compensation on account of land acquired by the PIU. However, compensation rates were decided in the Private

Negotiation Committee Meeting held on 05.07.2021 in which he was also present and accepted the decision (refer **Annexure VIII B**). PAP filed a petition in the hon'ble court, challenging the decision of Private Negotiation Committee and claimed that he along with 06 other (who were working in his temporary food joint) has suffered income loss to land acquition. He claimed that he along with some of his relatives and sons were running a makeshift dhaba (eatry point), which was temporary arrangement with wooden cart, chairs and tables. Further, in the petition, he claimed that compensation amount of land acquired and the left over land which is of no use to him and which he requested PIU to acquire, needs to be assessed on the basis of RFCTLARR Act 2013. For his entire land, PAP wants compensation on commercial rates. Since the matter has become sub-judice, PIU will pay the compensation as decided by the hon'ble court even. Till the judgement is passed by the court, the calculated compensation will be deposited in the project's Escrow account.

26. If the court decides a higher rate, then the additional amount to this deposited amount will be paid to the landholder. Regarding the loss of livelihood, the PIU officials have visited the site and have done their assessment. It was noted during the assessment that the petioner has made a make shift eatery joint which is a movable wooden structure and there will be no impact on his livelihood due to the project. So, PIU has decided to pay for loss of land only. However, if hon'ble court decides that his livelihood is also impacted then PIU will also compensate PAP on account of livelihood loss.

2.4. Socio-economic Profile of the affected households/families

27. The socio-economic survey was carried out with the purpose to create a broad database of the project-affected persons (PAPs) and understand the social profile of the project area. It helps in appraising the positive as well as negative changes in the lifestyle of the communities in the project influence area due to project intervention. As per the socio-economic survey16 project-affected households comprises of 71 PAPs(excluding the socio-economic details of one HH). The average household size amongst the surveyed affected households is 4.4. The primary source of livelihood of the majority of the households is small business and/or private/government jobs. Based on the primary data collected during the socio-economic survey, an assessment of the socio-economic profile of the affected population is outlined in the following sections.

2.4.1. Religious groups and Social Category of PAF

28. The survey findings show that all PAFs belong to the Muslim/Islam religion and all fall in the General category. The sub-project does not have any adverse impact on SC & ST people.

2.4.2. Vulnerable Groups

29. An assessment was made to bring out the vulnerable PAF (Below Poverty Line families, Women-headed Households (WHH), Lonely old aged and physically challenged) headed households. Out of the 16 PAHs, none of the households are vulnerable.

2.4.3. Occupational pattern

30. As noted during the socio-economic survey, the PAF are engaged in private/government jobs and small businesses and agricultural activities. But agriculture is not their primary source of income.

2.4.4. Income level of the PAF

31. The average household income of the PAHs is Rs. 34,000/ month (approx.). None of the PAF comes under BPL category¹.

¹The definition of BPL is whose "Monthly per capita income in the Jammu & Kashmir is Rs. 891 in rural areas and Rs. 988 in urban area as per the "Press Note on Poverty Estimates, 2011-12 by the Planning Commission, Govt. of India.

3. REGULATORY FRAMEWORK AND ENTITLEMENTS MATRIX

3.1. Introduction

- 32. The Resettlement Policy Framework (RFP) has been prepared for JTFRP with the objective to mitigate any potential adverse impacts. RFP is a guiding tool in deciding the assessment procedures and mitigation measures to minimize any likely negative impacts due to any subproject under JTFRP. The Resettlement Policy Framework for JTFRP provided in ESMF is drawn following the World Bank's Safeguard Policies, National policy, and Union Territory's policies on land acquisition.
- 33. Under this sub-project, land measuring about 6262 m^2 (Private land = 2220 m^2 and Govt. land = 4042 m^2) i.e 0.6262 ha needs to be acquired for the development/construction of approach roads from both ends of the bridge.

3.2. Applicable World Bank Safeguard and J&K land acquisition policies

34. The applicability of World Bank Safeguard policies and J&K Land Acquisition Policies are discussed in Table 2.

Table 2: Legal and Regulatory Framework

Policy	Key Features	Applicability to the Project
OP/BP 4.12	The policy covers not only physical	Applicable
Involuntary	relocation but any loss of land or	Construction of bridge
Resettlement	other assets resulting in relocation or	approaches would require
	loss of shelter, loss of assets, access	procurement of private land
	to assets, loss of income sources	through private negotiation.
	and means of livelihoods, whether or	
	not the affected people must move to	
	another location	
	Intended to avoid or minimize	
	involuntary resettlement, improve	
	former living standards, income	
	earning capacity, and production	
	levels of the affected population	
	Requires identification of "those who	
	have formal legal rights to the	
	concerned land (including customary	
	and traditional rights recognized	

Policy	Key Features	Applicability to the Project
	under the laws of the country) and public participation in resettlement planning as part of SA	
OP/BP 4.10 Indigenous Peoples	The purpose is to ensure Indigenous People benefit from Bank-financed development and to avoid and mitigate adverse effects on Indigenous Peoples. Applies to projects that might adversely affect Indigenous Peoples or when they are targeted beneficiaries. Require participation of Indigenous Peoples in the creation of "Indigenous Peoples Development Plans"	Not Applicable The impacted titleholders do not belong to any indigenous group and none of them belong to any SC/ ST category.
State Land Acquisition Act 1990 (1943 AD)	The act provides the legal framework for land acquisition for public purposes in J&K. It enables the State Government to acquire private lands for public purposes and seeks to ensure that no person is deprived of land except under the act. The general process for land acquisition under the act is Private Negotiation and /or Compulsory acquisition under the provision of the act.	Applicable The land would be acquired through private negotiation.
RFCTLARR Act 2013	The Act provides the framework for acquiring land with proper Resettlement and Rehabilitation of the PAPs.	Applicable. In the 2nd PNC it was recorded that land measuring 01 kanal 10 M and 2 ½ Sirsai, which is the remaining land of one of the landholders upon acquistion and

Policy	Key Features	Applicability to the Project
		is of no use to him, will be
		acquired under RFCTLARR
		2013. However, the PAP has
		moved to court of law, therefore
		process of land acquisition is on
		hold till the decision from
		Hon'ble High court delivered.

3.3. Mode of Land Acquisition

- 35. The land for the bridge sub-project will be procured/acquired through private negotiations as stated in the ESMF of JTFRP. The process of procuring land through private negotiation is detailed out in Jammu and Kashmir State Land Acquisition Act (1990). All the compensation and assistance (wherever applicable) will be provided before taking legal possession of the required land under the project.
- 36. During ARAP implementation, if the PAPs desire, efforts will be made to provide temporary employment through their engagement in the civil works. However, none of the PAP expressed their willingness to be associated with civil/construction activities during implementation.
- 37. Ensuring there is no income or access loss to anyone during subproject construction is the responsibility of PIU/contractors. However, a proper SMP has been developed to monitor and ensure that social issues associated with the sub-project are taken care of.
- 38. Compensation and other assistance wherever applicable will be disbursed to the project-affected persons before taking possession of land for the commencement of civil works after proper verification of documents by PIU and concerned revenue authorities.

3.4. The procedure of Land Acquisition

- 39. The following procedure shall be adopted for the required land acquisition:
- 40. Land Acquisition through private negotiation under J&K LA Act 1990: As per the rules of the State Land Acquisition Act 1990 (1934 AD) land for the public purpose could be acquired through two processes. (i) Private Negotiations (ii) Compulsory Land Acquisition. The approved Environment and Social Management Framework (ESMF) has ruled out compulsory land acquisition and suggested land procurement/acquisition only through direct purchase by government or private negotiation. Since the landowners have shown their willingness to provide their land through private negotiation, so the preferred mode for the acquisition of land will be private negotiations only. The following steps are being followed under Jammu and

Kashmir Land Acquisition Act 1990 (Annexure-VII).

- (i) Placing of Intent by Intending Department: PWD(R&B) department being the implementation agency will prepare a report on the required land and send a request to the concerned Collector to acquire the selected land parcels.
- (ii) Preparation of the Revenue Record: (Shajra and Khasra): A Shajra map is a detailed map of the Village/Mohalla that is used for legal and administrative purposes about land ownership and boundaries of survey numbers. In J&K Shajra map gives each parcel a unique number. A Khasra is an index register to the map, listing, by number, all the fields, and their area, measurements, ownership, etc. PIU has already collected the revenue records and identified the legal owners of the required land parcels.
- (iii) Issuance of Land Acquisition Notification: The Collector has issued a notification under Section 4 (i) along with a corrigendum for procurement of land.
- **(iv) Conducting of the Private Negotiation**: After the lapse of fifteen days, the concerned deputy commissioner is requested by the Collector to call a meeting of a private negotiation committee of which the concerned District Collector is the Chairman. Other members are:
 - 1. Collector (Land Acquisition) to whom indent is placed
 - 2. The engineer from Intending Department
 - 3. Collector (Land Acquisition) of concerned District
 - 4. District Superintending Engineer
 - 5. Concerned Tehsildar
 - 6. Concerned Naib Tehsildar
 - 7. Land Owners
- 41. Before initiating the negotiations, the committee ascertains the maximum price which is offered for landowners if acquired by the private negotiations. The District Collector considers the following things:
 - (a) Directs Tehsildar to communicate the rates
 - (b) Refers to the Master rates approved by the Divisional Commissioner concerned
 - (c) Refers to the rates at which the land has been earlier acquired in the nearby area
 - (d) Utility and Location of the land
- 42. After taking into consideration all the above information, appreciated rates are offered and negotiated with the landowners.
 - (v) Consent Award: The system of consent award requires an additional solatium to be paid to the consenting titleholder, which has to be determined by the PMU.
 - (vi) Compensation for structures and other assets: The compensation for structures

includes the market price of the assets to build/procure a replacement asset, or to repair if affected partially. In determining the replacement cost, depreciation of the asset and the value of the salvaged materials are not taken into account. An addition of 30% is made to the replacement value. However, for this subproject, there is no requirement for the acquisition of structures as the land to be acquired is open land.

3.5. Status of Land Acquisition

- 43. The negotiations with the land owners for both approaches have been carried out in the Private Negotiations Committee (PNC) in order to arrive at a negotiable land compensation rate. The first PNC was held on 02-01-2021 where the rates for the right approach (Manigam side) were finalized. Minutes of the PNC Meeting annexed as Annexure-VIII(A). The second PNC for the finalization of land rates for left approach (Wayil side) was held on 05-07-2021. Minutes of the PNC Meeting annexed as Annexure-VIII(B).
- 44. The negotiated rate for the land was fixed at Rs. 23.10 lacs per kanal (505 m²) for the right approach (Manigam side) while as it was fixed at Rs. 12.25 lacs for left approach (Wayil side). Further, as per the request of one landowner of left approach (Wayil side), remaing land area(s) after the acquistion which is of no use to him, measuring to a total of 7423 sft, was agreed by PIU to be acquired as reflected in the minutes of 2nd PNC meeting held on 5.07.2021 (Annexure VIIIB).

3.6. Valuation of Land/Structure/Asset

- 45. The Valuation of land was done by the below-mentioned procedure -
 - Total Area of Required Land piece/affected Land was measured by a team comprises of Assistant Executive Engineer (AEE), Junior Engineer (JE), Representative of the contractor, Patwari Halqa/Revenue Officer, Social Expert in presence of the Land Owner/its Inheritors.
 - The Valuation of the land has been done based on the Notification issued by The Collector/Deputy Commissioner, Ganderbal for the preparation and revision of the Market Value/ Stamp Duty Rates for the year 2020 and 2021. The rates shall remain valid till 31st December 2021 (Annexure-IX).

3.7. Entitlement Framework

46. All PAFs who are identified in the subproject areas on the cut-off date will be entitled to compensation for their affected assets, and rehabilitation measures (as outlined in the entitlement matrix below in table number 3). Compensation eligibility is limited by a cut-off date as set for this project on the day of the completion of the census survey which is 20.06.2020 in this case. PAPs who settle in the affected areas after the cut-off date will not be eligible for

compensation and assistance.

Table 3 : Entitlement Matrix

Typeof Loss	Identification of Affected Households	Entitlement	Entitlement details
A. LOSS OF LAN	ID		
1. Loss of agricultural Land	PAPswith legaltitles/ rights, recognizable legal rights,usufruct and traditional titles/rightsforaffected land	Land-for-land or compensationin cash at replacement value	(i)In case of partial impact on land with there maining land economically viable for unimpaired continued use, compensation in cash at replacement cost agreed through private negotiations u/s J&K LAAct, 1990 will be given. (ii)In case of loss of entire land holding, the PAPs will be entitled to: (a) replacement land of equivalent productive potential if available to EA and acceptable to the PAPs; Or
			(b))where suitable land is not available or the location is not acceptable to the PAPs, compensation in cash for the entire land holding agreed through private negotiations u/s J&KLA Act,1990.
B: LOSS OF CRO	OPS AND TREES		
Loss of cropsand trees	Owner/operators/tenan ts affected	Compensation at "market value"	Advance notice to PAPs to harvest their crops b) In case of standing crops, cash compensation for loss of agricultural crops at currentmarket value of mature crops based on average production c) Compensation for loss of timber trees at current market value of wood/timber orfirewood, depending on the kind of tree, to be computed by concerned department In case of fruit trees, compensation at average fruit production to be computed byconcerned department
C:UNIDENTIFIED	D IMPACTS:		
Any unanticipated adverseimpacts due to project intervention			Any unanticipated consequence of the project will be documented and mitigated based on the spirit of the principles agreed upon in this policy framework.

47. The Implementing Agency will provide replacement cost for affected land following the agreed entitlement framework prepared for this project loan. Adequate provisions have been made in the ARAP to cover the losses caused as a result of permanent land acquisition under the project. Further, any unanticipated impact shall also be addressed as per the applicable policies to the sub-project.

4. STAKEHOLDER'S CONSULTATION

4.1. Introduction

48. Public consultations with stakeholder were conducted during the ARAP preparation for the subproject. Consultations were held on bridge site on September, 2018 and July 2020, in accordance with the WB ESMF-JTFRP protocol which is prerequisite for the ARAP. Meetings and community interactions were organized to involve different stakeholders, particularly project-affected persons (PAPs), line departments and PIU. Further, consultations were conducted with PAPs from 19.11.2022 to 23.11.2022 to ascertain whether there are any further impact on livelihood of the people (Annexure XII).

4.1.1. Objective of the Public Consultation

- 49. Consultations were held with both the primary and secondary stakeholder such as identified PAPs, PIU/PMU, roadside shopkeepers and road users. The objective of the public consultation was to inform and educate the PAPs and other stakeholders about the proposed action before the finalization of design to include their suggestions and inputs. Public consultation venues were selected in such a way that all the stakeholder such as landowners, employees, business community and others can attend the meeiting easily. The following issues/ points were discussed in the public consultation:
 - Technical design, land requirement and compensation;
 - Voluntary land donation or through private negotiation;
 - Awareness of the sub-project and its components;
 - Livelihood losses if any
 - Participation in Private Negotiation Committees
 - Benefits of sub-project to the local community;
 - World Banks Social Safeguards policy and land acquisition act 1990.
- 50. Consultations were conducted with the affected persons during the census survey and community consultations were also conducted at the subproject site. Issues discussed during these consultations/ interactions and the suggestions received from the stakeholders are presented in the following sections. The signature sheets and photographs are attached as Annexure-X and XI.

4.1.2. Stakeholder's Consultation

51. Stakeholder consultations were conducted, and issues raised and suggestions given by the local people are detailed in Table 4.

Table 4: Community Consultation Summary

SI.No.	Location	Date	No. of Participants	Issues discussed	Response from the community/ PAPs	Action required/taken
1	Wayil	13-09-18	16	 Requirement of the bridge. Compensation and land requirement was provided. They were aware that bridge sub-project require acquisition of private land for the development of approach roads from both ends of the bridge. Provisions for PAPs under World Banks Social Safeguards Policy and Land Acquisition Act 1990 were explained to them. 	Earlier attempts to construct the bridge failed, therefore community have great expectation from JTFRP. People were ready to give there land for the sub-project through private negotiation. Information about Compensation and land requirement Was shared with the participants.	Payment of compensation before start of the civil work will be ensured by the PIU and Contractor.
2	Wayil	20-06-20	33	 Requirement of acquisition of private land for the development of approach roads from both ends of the bridge. Provisions for PAPs under 	People were aware about the land requirement. They were ready for giving land through private negotiation.	Payment of compensation before start of the civil work will be ensured by the PIU and Contractor.

				World Banks Social Safeguards policy and Land Acquisition Act 1990 were explained to them.		
3	Manigam	19.11.2022 to 23.11.2022	PAPs	 Livelihood loses Participation in PNC and acceptance of the decision of PNC Any loss of structure and crops 	Except one PAP Mr. Zahoor Ahmad Khan, none raised issue of income loss due to land acquisition. It was disclosed that people were taken on board by PIU during rate negotiation in PNC.	Resolution of issues pertains to one Mr. Zahoor Ahmad Khan

4.1.3. Public consultation (19.11.2022 to 23.11.2022)

52. Follow-up consultation meetings were conducted from 19.11.2022 to 23.11.2022 (Annexure XII). Some of the PAPs from Manigam side could not attend consultation meetings; these are; Abdul Rashid, Noor Mohammad, Gulam Ahmad S/o Anwar Zargar (Khasra number 480,490 min); Nisar Ahmad S/o Ghulam Mohi-ud-din Lone (Khasra number 482); Suna ullah S/o Gh Ahmad Ganai (Khasra number 484); Sami-ullah S/o Gh Rasool Hafiz (Khasra number 485) and Shafiqa Parveen (Khasra number 486). Among those who could not attend public consultations, except the family of Anwar Zargar, rest are losing only 1-3 sirsai² of land. Anwar Zargar's family was approached, however due to busy schedule, they could not make it to the public consultation meetings held from 19.11.2022 to 23.11.2022. Details are given below in the table no 5.

Tabel no 5: Issues discussed and Response from PIU in Follow-up Consultations

Consultation Date	Issues Discussed	Response of PIU/PMU	Remarks
19.11.2022 to 23.11.2022	Continuity of Consultations with the PAPs	PIU ensured that all PAPs will be consulted continuously.	
	Land Acquisition	Land owners participated in the PNC for negotiation of land rates and were on board in all meetings.	
	Issue of one Mr. Zahoor Ahmad Khan, owner of (makeshift, temporary arrangement which is main source of his livelihood)	It was make shift arrangement i.e. temporary (wooden cart, chairs etc). His mains source of income is his handcraft business in Srinagar city and service. Now, the matter has become subjudice, PAP went to the court of law for livelihood loss as	

² One Sirsai is equal to 30.25 sft

_

	well. In case hon'ble court direct to compensate livelihood loss, the decision will be honoured by the PIU	
Livelihood/ Income loss.	As per the SIA study, no livelihood loss was envisaged. PIU, however, on claim of one PAP responded that since the matter has become subjudice, the decision of the hon'ble court in the matter will be honoured.	
Crop loss	Compensation on account of crop loss included in the budget.	
Full payment of compnesation	PIU confirmed that full compensation will be disbursed by 31 March, 2023, barring court case. Compensation amount on account of land of one PAP who approached court of law and those who will accept compensation after decision of the hon'ble court can only be disbursed after court deliver the decision. Till that time the compensation amount will be deposited in the project's Escrow account.	

Stone Crusher Unit and the hallow concrete brick unit near approach road (towards Sonmarg/right approach) requested for the propoer access route to be provided during construction of the approach roads	Better road accessibility provided by the PIU.	
Dependency upon land acquired		None is absolutely dependent upon the acquired land for livelihood. One PAP claim for livelihood loss and has gone to court. The matter is subjudice and PIU will take necessary steps depending on court's order.

4.2. Disclosure of Project information

- 53. The Jammu & Kashmir Right to Information Act 2004 gives the right to persons to obtain any document and information relating to the affairs of the state or public body. Information dissemination and disclosure is a continuous process since the beginning of the project. English version of the ARAP along with land record in urdu, after its approval from World Bank, will be placed in PWD(R&B), District Collector Office, Project Management Unit (PMU) office, and World Bank and JTFRP website.
- 54. Disclosure of information to the PAPs and others will be done continually through consultation which is a continuous process. The Social Development Specialist through PIU will keep the PAPs informed about the impacts, the compensation, and assistance proposed for them, and facilitate their grievance redressal if any due to sub-project activities.

5. INSTITUTIONAL ARRANGEMENTS FOR ARAP IMPLEMENTATION

5.1. Institutional Arrangement

- 55. A project steering committee has been set up for the overall strategic guidance andmonitoring of the project. It is headed by Chief Secretary and comprises of all involved line departments and additionally departments of planning, environment and social welfare. A Project Management Unit (PMU) for the project (JTFRP), housed in Jammu & Kashmir Economic Reconstruction Agency (JK ERA) is responsible for the overall management of the "Jhelum Tawi Flood Recovery Project (JTFRP)". This PMU is headed by Chief Executive Officer (CEO). The Social Development Specialist has been positioned in PMU to provide assistance and support for addressing all safeguard-related issues during documentation, execution, and implementation of ARAP and monitoring.
- 56. The Chief Executive Officer (JKERA/JTFRP) will be responsible for overall coordination, reporting, technical assistance, monitoring, and budgeting of all the components associated with the project. The CEO will have the administrative and financial powers for the implementation of the project including the implementation of ARAP. The Chief Executive Officer (CEO) will be supported by Director Technical, Director Planning and Coordination, Director Disaster Management, Executive Engineers, AEEs, and Social Development Specialist. The PMU will be responsible for providing overall policy guidance, training, and capacity-building support to PWD(R&B) to ensure compliance with World Bank's Safeguard Policies and applicable state and other acts, notifications, guidelines, etc. Social Development Specialist at PMU will ensure that all social safeguards issues are complied with as detailed out in ARAP. Social issues will be coordinated by Social Development Specialist (SDS) within the PMU and PIU. PMU will be assisted by Social Management Expert, Project Management Consultants (Technical Assistance and Quality Audit Consultants) for technical support and advice, monitoring and impact evaluation, etc.

5.2. Implementation Arrangement

57. For the implementation of component 3 of the project, PWD(R&B) will be the Project Implementation Unit (PIU). The PIU will coordinate with the Land Collector and other revenue officers of the project area wherever there is land acquisition/purchase involved.PIU will be further strengthened by appointing a dedicated Social Safeguard Officer who will ensure compliance at the PIU level and report through proper channels to Social Development Specialist at PMU. The SSO at PIU will report to PIU Head and seek guidance from SDS at PMU aboutthe implementation of ARAP. Thus, SSO will be the main link between the PWD(R&B) and PMU, JTFRP for implementation of ARAP.

Table 5: Institutional Roles and Responsibilities

Activities	Agency Responsible	
Subproject Initiation Stage		
Finalization of sites/alignments for subprojects	PIU	
Abbreviated Resettlement Action Plan-Preparation Stage		
Conducting Census of all project affected persons	Contractor/PIU/DC	
Conducting FGDs/meetings/workshops during SIA surveys	Contractor/PIU/DC	
Computation of replacement values of land/properties	Dist. Collector /PIU/Adm of	
proposed for acquisition and for associated assets	U.T	
Categorization of project affected persons for finalizing	PIU/PMU	
entitlements		
Formulating compensation and rehabilitation measures	PIU/PMU/Adm of U.T	
Conducting discussions/meetings/workshops with all project	PIU/PMU/TAQAC/DC	
affected persons and other stakeholders		
Fixing compensation for land/property with titleholders	PIU/Dist. Collector	
Finalizing entitlements and rehabilitation packages	PIU/PMU	
Disclosure of final entitlements and rehabilitation packages	PIU/PMU	
Review of ARAP	PMU	
Approval of Abbreviated Resettlement Action Plan	PMU/WB	
Sale Deed execution and payment	PIU/Dist. Collector	
Taking possession of the land	PIU/Dist. Collector	
Abbreviated Resettlement Action Plan-Implementation		
Stage		
Implementation of proposed rehabilitation measures	PIU/ PMU/TAQAC/ Dist.	
	Collector	
Consultations with project affected persons during	PIU/PMU/Dist.	
rehabilitation activities	Collector/TAQAC	
Grievances Redressal Monitoring	PIU/PMU/GRC/Adm of U.T	

5.3. Training skill and Capacity building

58. The capacity building and training of all the agencies is the most vital component towards the successful and timely implementation of ARAP. The below section provides the broad areas of capacity building and training to be planned for the project authorities involved in the implementation of ARAP are presented in table 6:

Table 6: Institutional Development Plan

Project Unit/ Agency Responsible	Proposed staff for RAP implementation/monitoring	Specific Roles and Responsibilities	Training Requirements
Project Management Unit (PMU)	Environment and Social Management Cell (ESMC), Social Development Specialist (SDS)	R&R/Land Acquisition Policy Guidelines/Legal Provisions ARAP Management, Planning, Budgeting M&E	Legal Provisions/Policies and procedures (LA & R&R) -ESMF Reporting requirements, Setting up Monitoring & Evaluation Indicators
Project Implementation Unit (PIU)	Social Safeguard Officer (SSO)	ARAP Implementation, Compensation, Resettlement,	Computation of replacement values of land/properties/assets (as per the laws and

Project Unit/ Agency Responsible	Proposed staff for RAP implementation/monitoring	Specific Roles and Responsibilities	Training Requirements
		livelihood recovery Assistance, and Capacity enhancement of PAPs Grievance Redress Management	applicable policies
Design Consultant (DC)/Contractor	Social Expert	Social Impact Assessment, Resettlement Action Planning, Legal Provisions/Policy Guidance/Entitlement, and Compensation and ensure R&R measures to comply with WB & State policies. Contract Management in light of social safeguards	State-specific Legal requirements Technical part
Implementing NGO (if required)	Social/Community Development Specialist along with Community Mobilizers	Community Mobilization, Grievance Redressal, Facilitation of Construction work, Labour Management, Safety Measures and awareness generation, and information dissemination	Project Components, R&R, and Social Safeguard issues Site-specific requirements Social Management Plan

6. GRIEVANCE REDRESSAL MECHANISM

6.1. Introduction

64. Grievance Redressal Mechanism (GRM) is a process that enables any stakeholder to make a complaint or a suggestion about the way a project is being planned, constructed, or implemented. A grievance is indignation or resentment stemming due to any project-related activity. In the subproject ARAP implementation, there is a need for an efficient grievance redressal mechanism that will assist the PAPs in resolving queries and complaints.

6.2. Composition and Functions of GRC

- 65. To address people's grievances related to land acquisition, resettlement and rehabilitation or any other social issue arising out of the subproject related activities; executing agency will establish two bodies, one at a local level (site level) and another at the District level. In case, the grievances are not resolved at these two levels, then they will be forwarded to R&R Committee at the Divisional level for this project which will be established under the Divisional Commissioner, of respective regions i.e. Jammu/Srinagar.
- 66. A Grievance Redressal Committee (GRC) will be set up at the Local level (site), District level, and R&R committee at Divisional level, the compositions, and functions of which is given below:
- 67. **Grievance Redress Committee at Local Level:** This committee/cell will work at the local level i.e. site level. This will comprise of the following members:
 - a. Engineer from PMU
 - b. Assistant Executive Engineer (PIU)
 - c. Site Engineer (PIU)
 - d. Local Revenue officer
 - e. Social Safeguard Officer
 - f. Ward Member/Halga Panchayat member
 - g. Women representative (Retired Officer/ Academicians/ Development Professional)
- 68. **Grievance Redress Committee at District Level:** In case grievances are not addressed at the local level or PAP/ aggrieved person is not satisfied with the decision delivered at the local level, he/she can approach the grievance redressal committee constituted at the district level. The following will be the composition of the committee.
 - a. District Collector
 - b. Director/Head PIU (Convener)
 - c. Nodal officer of the Project Component (PMU)

- d. Nodal Officer (Social Safeguards, PMU)
- e. Representative of PRIs
- f. A Prominent Women (Retired Officer/ Academicians/ Development Professional)
- g. A senior representative of SC/ST Welfare Board
- 69. **Division Level Redressal Committee (DLC):** In case, grievances are not addressed at the local and district level, the same will be forwarded to the Divisional Level Redressal Committee through PMU. The committee will provide a major platform to people who might have objections concerning the decisions taken at the two previous levels. The committee will look into the grievances of the people and will assign responsibilities to implement the decisions of the committee. This Committee (after formation) will be convened by the Chief Executive Officer, ERA/JTFRP, and headed by Divisional Commissioner Jammu/Srinagar. This committee should meet every quarter to solve grievances received in office and will decide within 03 months of receiving the grievance/complaint. Nodal Officer (Social Safeguards) will coordinate the meetings. This committee will also provide policy-related directions to the Grievance Redressal Committee and the participating departments about land acquisition and resettlement and rehabilitation.

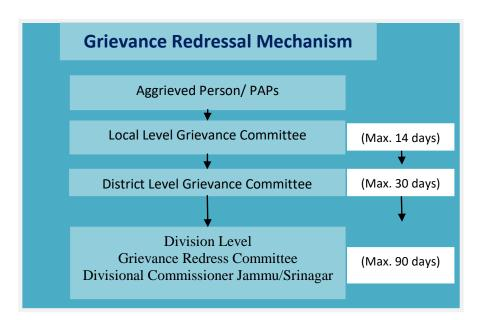


Figure 2: Structure of Grievance Redressal Mechanism

- 70. The following will be the composition of the committee (DLC):
 - a. Divisional Commissioner, (Chair)
 - b. Chief Executive Officer, JTFRP/JK ERA (Convener)
 - Heads of participating departments
 - d. Director Technical (PMU/JTFRP)
 - e. A senior representative, one each from BC & EBC and SC & ST Welfare
 - f. A senior representative of the revenue department

- g. A senior representative of the Disaster Management Department
- h. Social Safeguard Specialist (Nodal officer, PMU)
- i. A prominent woman representative (Retired/Development Professional/Academician)
- j. A PRI representative
- k. A representative of PAPs who can articulate well.
- I. PAPs who can articulate well.

6.3. The procedure of Grievance Redressal

- 71. The Project Affected Persons/aggrieved party can give their grievance verbally or in writing. They can also register their grievance on the web portal of PMU and PIU i.e. PWD(R&B). They can also register their grievances at Project sites. Grievance received by any medium will be forwarded to PIU for resolution. PIU will forward it to the local level grievance committee which will try to resolve the grievances in a maximum period of 14 days and report to the PIU head who will, in turn, forward the action taken to the Chief Executive officer at PMU.
- 72. In case the aggrieved person is not satisfied with the decision delivered at the local level or the grievances are not resolved, the same shall be forwarded to the district level committee, headed by District Collector for resolution. No grievance can be kept pending for more than a month at the Collector level which means the committee has to meet every month. PMU, JTFRP will monitor the implementation of the decision of the committee.
- 73. In case the aggrieved party is not satisfied with the proposed redressal measures, it can approach the Divisional Level Redressal Committee, headed by Divisional Commissioner, Jammu/Srinagar. If the aggrieved party is not satisfied with the decision delivered or the committee is not successful in resolving the grievances, they can approach the court of law on their expenses.

6.4. Approach to GRC

- 74. Project Affected Person/aggrieved party can approach to GRC for a redress of his/their grievances through any of the following modes-
 - a) Web-based: The Grievance corner at PMU, JTFRP, and PIU is functioning.
 - b) **Telecom-based:** Official landline number of PMU/PIU and mobile phone of concerned engineer and Social Development Specialist (PMU) will be given on each site. If needed a toll-free number will be issued by the PMU/PIU.
 - c) Through LGC: The LGC will collect the problems & issues of the community or affected persons and try to resolve the same within the stipulated timeline. They will also inform about the same PIU / PMU through email or any other official communication. A grievance register will be maintained by the contractor/PIU at each site office. The

- phone number of the concerned engineer shall be displayed at the site so that the aggrieved person can contact the concerned site engineer in case of an emergency.
- d) **Through PMU:** PAPs/aggrieved party can register/file grievances directly to the PMU also. PMU will en-route the same through PIU to the site engineer who will try to resolve it within the stipulated time and the rest process will follow.
- e) Besides the grievance redress mechanism of JTFRP, the state has an online grievance monitoring system known as Awaz-A-Awam (People's voice). The PAPs can also lodge their grievance online at http://www.jkgrievance.nic.in if any, during the project implementation.

6.5. Legal Options to PAPs

75. The PAPs can address their grievances through the Grievance Redressed Mechanism as discussed above. In case they are not satisfied with the GRC decisions, they can approach through a general legal environment consisting of the court of law to address their grievance. These options will be disclosed to the PAPs during the public consultation process, through Project Information Bureau (PIB) and flyers in the Urdu language.

6.6. Details of Court Case in the project

- 76. One of the PAP named Mr. Zahoolr Ahmad Khan has approached the Hon'ble High court in order to address issues pertaining to land acquisition. A court case has been filed by Mr. Zahoor Ahmad Khan S/o Ali Mohammad Khan R/o Mukhtiphukhari (Srinagar) along with six others on 09.08.2021. Mr. Zahoor Ahmad Khan has mentioned in the petition that they were earning their livelihood from a make shift dhaba. A total of 3 kanal3 1 malra4 (16604 sft) of land from khasra numbers 416 and 417 has been acquired by the PIU (R&B) Kashmir (**Annexure XVI**). In the petition he is claiming compensation for loss of land and livelihood.
- 77. It is stated in the petition filed that although the notification was issued in 2019 under JK State Land Acquisition Act 1990 but in the meantime the character of State changed to the Union Territory and passing of award and disbursement of compensation was pending still pending at that time. The petitioners claimed that since the award was not passed before the declaration of the State as UT, therefore the new Land Acquisition Act i.e., Right to Fair Compensation and Transparency in Land Acquisition Rehabilitation and Resettlement Act 2013 is applicable for any land acquisition. Various provisions, specifically section 19 of the

³ 1 kanal is equal to 5444 sft

⁴ 1 Marla is equal to 272 sft

RFCTLARR 2013 has been highlighted by the petitioners. Based on this, the petitioner demanded compensation of acquired land on commercial rates as per RFCTLARR 2013. However, the same petioner had accepted the land rates finalized during PNC meeting held on 5.07.2021 (Annexure VIII B).

78. In the petition he also requested to acquire his left-over land of 1 Kanal and 5 sirsai 5 (5746.5 sft) as per RFCTLARR 2013. Beside loss of livelihood, he claimed that the land under acquisition is of commercial value and at some other place alternate land of equal market value may be provided to him.

⁵ 1 Sirsai is equal to 30.25 sft

7. ESTIMATED COST AND R&R BUDGET

7.1. Introduction

- 64. A consolidated overview of the budget is provided and the cost estimates given below shall be viewed accordingly. R&R budget has been worked out for the sub-project based on impacts identified during the census survey. The land requirement for the sub-project was estimated on the basis of prudent design and preliminary assessment.
- 65. The resettlement budget was prepared given the preliminary assessment of the impact on private land. The impact on private land will be compensated and resettlement assistance wherever applicable will be provided following the provisions as contained in the Environment and Social Management Framework (ESMF) as adopted for JTFRP.
- 66. The resettlement cost estimate for the subproject will also include the cost of ARAP implementation support, monitoring, evaluation, and contingency provision amounting to 10% of the total cost. The government of U.T will be responsible for releasing the funds for resettlement on time. Unit rates of land acquisition are calculated as per the land rates notified by the Collector/Deputy Commissioner, Ganderbal for the Year 2020 and are valid till 31st December 2020. The new land rates for the year 2021 are yet to be notified by the Government.

7.2. Cost of land

67. The Valuation of the land was done on the basis of notification issued by The Collector/Deputy Commissioner, Ganderbal for preparation and revision of Market Value/Stamp Duty Rates for the year 2020 and 2021 for Urban & Rural areas of district Ganderbal. The rates were finalized through the private negotiations held with the land owners on 02.01.2021 and 05.07.2021 (Annexure VIIIA and VIIIB). PAP, who had went to the court of law also accepted the land rates finalized during PNC meeting held on 5.07.2021 (Annexure VIII B). The total cost of land as per agreed rate is Rs.98,55,582/- and is presented in Table 7.

SI. Name of Item/Variety **Unit of** Affected The total cost of Rate No. etc. area Area land (INR) Wayil side (Left m^2 1 1768 2425.74 42,88,708 Approach) 2 Manigam side (Right 1217 4574.26 55,66,874 Approach) 2985 98,55,582 otal

Table 7: Estimated Cost of the Land

7.3. Cost of crop loss

68. Cost for crop loss in 04 land parcels used for paddy cultivation has been calculated as per the communication issued by the Chief Agricultural Officer, district Ganderbal vide his letter

number 4170 dated 27-09-2021 annexed as **Annexure-XIII**. The total cost of crop loss is Rs. 17,541 and is presented in Table 8.

Table 8: Estimated Cost of the Crops

SI. No.	Name of Item/Variety etc.	Unit of area	Affected Area	Rate	The total cost of land (INR)
1	Manigam side (Right Approach)	m²	1054.8	16.63	17,541
	Total		1054.8		17,541

7.4. R&R Assistance

69. R&R assistance includes assistance need to be paid to the affected families and includes transition cost, transportation cost, assistance to vulnerable people, etc. The subproject does not involve any R&R assistance as there is no impact on the structures either commercial, residential or CPR. None of the affected family falls under vulnerable groups. The micro plan for each of the PAH/F is attached as **Annexure-XIV**.

7.5. Total R&R Budget

70. The estimated budget, by cost and by item, for land, crops including monitoring and evaluation and contingencies is approximately Rs.1,41,12,778/- (1.41 Crores). Contingency provisions are also available to take into account variations from this estimate. The budget will be indicative of outlays for the different expenditure categories. A detailed summary of the estimated budget is given below in table 9.

Table 9: Estimated R&R Budget-Summary

SI. No.	ITEMS	Reference	Budget (Rs.)
1	Estimated Land Acquisition Cost	Table 7	98,55,582
2	Solatium Charges @ 30% (Land)		29,56,675
		Sub-Total	1,28,12,257
3	Estimated Cost of crop loss	Table 8	17,541
		Sub-Total	17,541
4	Contingencies {ARAP Implementation support (NGO, to	rainings etc) @ 10%	12,82,980
		Grand Total	1,41,12,778
	Rupees One Crore Forty one Lac Twelve Thousand Seve	en Hundred and Seve	enty eight only

71. These costs will be updated and adjusted to the inflation rate as the project continues and in respect of more specific information such as extra number of PAPs during implementation if any, and unit costs will also be updated when necessary. The budgetary allocation for the rehabilitation component of the project has been determined based on the anticipated impacts, entitlement options as defined in the approved entitlement matrix and the requirements to be fulfilled as per the directives under the entitlement Matrix approved by JTFRP and guidelines prescribed by the World Bank.

- 72. Project Implementation Unit, concerned District Collector, Director Technical along with Social Development Specialist (PMU), will ensure that payment, in all cases released to the project affected people and genuine claimants on time. Before disbursement of compensation, proper revenue record will be verified with the help of concerned District Collector. Besides, all R&R assistance (wherever required) will also be disbursed after proper verification of documents/record and applicable policies. Assistance from revenue officer of PIU will also be obtained for all the revenue related issues.
- 73. Compensation disbursement is under progress and PIU has confirmed that all PAPs will be compensated by 31 March, 2023, barring the court case matter and those who are waiting decision of the hon'ble court. For the landholders who have filed court case, the compensation amount will be deposited in an Escrow account and will be disbursed upon court's judgement. In case the Court decides a higher compensation then the additional amount will be added to the amount desposited in the Escrow account and the full compensation will be disbursed as per court's order.

8. IMPLEMENTATION SCHEDULE

8.1. Implementation Schedule

74. The implementation schedule followed for various activities has been given below.

Table 10: Implementation Schedule

Activities	Timeline	Remarks
Land Notification by Revenue Deartment	26.11.2020 vide notification number DCG/LAS/20/F- 28/2726-33	
Cut off date for Census and socio-econimc survey	20 June, 2022	
Consulation with PAPs	13-09-18, 20-06-20, 19.11.2022 to 23.11.2022	Continuous process
Issuing of notice to the PAPs	26.11.2020 vide notification number DCG/LAS/20/F- 28/2726-33	PIU consider this notification as notice to the PAPs.
Formation of PNC committee and PNC meetings	PNC meetings conducted on 02.01.2021 and 05.07.2021	PNC Committee formation is based on the Sate Land Acquisition Act 1990.
Disbursement of the compensation	Under process	PIU has confirmed that all PAPs will be compensated by 31 March, 2023, barring the court case matter and those who are waiting decision of the hon'ble court.
Monitoring	Continuous process	Continuous process
Rehabilitation of temporarily occupied lands, if any	Within 2 months post completion	

75. The process of disbursement of compensation has been started. Out of 10 affected households from Manigam side approach road, 03 has been compensated fully, for 07 the

disbursement is under process (Annexure XV). For wayil side approach road, out of 07 PAPs, compensation for only one PAP (Abdul Rashid Bhat) is under process. One PAP (Zahoor Ahmad Khan) went to the court of law (Annexure XVI) and rest i.e., 05 affected households in the Wayil side approach road agreed to accept compensation only after the decision from the Hon'ble high court. PIU will make efforts to disburse the comepnastion amount to these 5 landholders but in case they do not accept the compensation and decide to wait for court's judgement, then their compensation amount will also be deposited in the Escrow account. Notices to affected persons for collecting their compensation are being dispatched by the revene department (Annexure XVII). Compensation disbursement is under progress and PIU has confirmed that all PAPs will be compensated by 31 March, 2023, barring the court case matter and those who are waiting decision of the hon'ble court.

.

Table 11: Status of ARAP Implementation

SI	SI Name of the Location G Khasra				Are	a Invo	lved	Compensatio	R&R	Disbu	rsement	Time Line for	Remarks
no	Head of the PAF		Vulnera bility	number	К	М	S	n Amount in Rupee	Assistance	Paid	Pending	payment of full compensation	
1	Mohammad Yousuf Rather S/o Abdul Sattar Rather	Wayil side Left Approach	Nil	409 Min	00	1.5	1.5	102083.5	Not Applicable	Not paid	Pending	31 March, 2023	Verification of revene papers is under process
2	Bashir Ahmad Rather S/o Abdul Sattar Rather	Wayil side Left Approach	Nil	409 Min	00	1.5	1.5	102083.5	Not Applicable	Not paid	Pending	31 March, 2023	Verification of revene papers is under process
3	Abdul Majeed Lone S/o Ghulam Hassan Lone	Wayil side Left Approach	Nil	414	00	01	00	61250	Not Applicable	Not paid	Pending	31 March, 2023	PIU and Revene department is ready to disburse compensation but due to internal land
4	Mohammad Shafi Lone S/o Ghulam Hassan Lone	Wayil side Left Approach	Nil	414	00	01	00	61250	Not Applicable	Not paid	Pending	31 March,2023	distribution issue between ladn owners, the disbursement of
5	Mushtaq Ahmad Lone S/o Ghulam Hassan Lone	Wayil side Left Approach	Nil	414	00	01	00	61250	Not Applicable	Not paid	Pending	31 March,2023	compensation has been put on hold till the matter resolved.
6	Zahoor Ahmad Khan S/o Ali Mohammad Khan	Wayil side Left Approach	Nil	416 & 417	0	30	6 ½	1881737	Not Applicable	Not paid	Pending	31 March,2023	PAP has approached Hon'ble High court for revision of rates. Matter become sub-judice. Compensation amount will be deposited in the Escrow Account.
7	Abdul Rashid	Wayil side	Nil	417	00	02	06	803056	Applicable	paid		31March, 2023	Full payment made.

SI	Name of the	Location	tion Khasra		ra Area Involved Comp			Compensatio	Compensatio R&R		rsement	Time Line for	Remarks
no	Head of the PAF		Vulnera bility	number	К	М	S	n Amount in Rupee	Assistance	Paid	Pending	payment of full compensation	
	Bhat S/o Abdul Wahab Bhat	Left Approach											
8	Abdul Rashid Zargar S/o Mohd.	Manigam/L ar side Right	Nil	480 Min	00	14	4 1/2	1674750	Not Applicable	Paid		31March, 2023	Full payment made.
	Anwar Zargar	Approach		490 Min	00	00	5 ½	70583					
9	Ghulam Ahmad Zargar S/o Mohd. Anwar Zargar	Manigam/L ar side Right Approach	Nil	480 Min	00	14	4 1/2	1674750	Not Applicable	Paid		31March, 2023	Full payment made
				490 Min	00	00	5 ½	70583					
10	Noor Mohammad Zargar S/o Mohd. Anwar Zargar	Manigam/L ar side Right Approac`h	Nil	480 Min	00	01	08	218167	Not Applicable	paid		31March,2023	Full payment made
11	Gulshan Akhter W/o Showkat Ahmad Ganai	Manigam/L ar side Right Approach	Nil	485 Min	00	02	07	320833	Not Applicable	Paid		31March, 2023	Full payment made
12	Mohammad Sidiq Gani S/o Ab. Razaq Ganai	Manigam/L ar side Right Approach	Nil	485 Min	00	01	04	166833	Not Applicable	Paid		31March,2023	Full payment made
13	Sami-ul-lah Hafiz	Manigam/L ar side	Nil	485 Min	00	00	01	12833	Not Applicable	Paid		31March, 2023	Payment under process

SI	Name of the	Location	m m	Khasra	Are	a Invo	lved	Compensatio	R&R	Disbu	rsement	Time Line for	Remarks
no	Head of the PAF		Vulnera bility	number	К	М	S	n Amount in Rupee	Assistance	Paid	Pending	payment of full compensation	
	S/o Gh Rasool Hafiz	Right Approach											
14	Suna ullah Ganai S/o Gh Ahmad Ganai	Manigam/L ar side Right Approach	Nil	484 Min	00	00	02	25667	Not Applicable	paid		31March, 2023	Full payment made
15	Habibullah Ganai S/o Mohd. Subhan Ganai	Manigam/L ar side Right Approach	Nil	481 Min	00	09	03	1078000	Not Applicable	Paid		31March, 2023	Full payment made
16	Nisar Ahmad Lone S/o Gh Moh- ud-Din Lone	Manigam/L ar side Right Approach	Nil	482	00	00	03	38500	Not Applicable	paid		31March, 2023	Full payment made
17	Mst. Shafiqa Parveen D/O Ghulam Rasool Mandoo (PAP who was initially not traceable	Manigam/L ar side Right Approach	Nil	486 Min	00	01	08	218167	Not Applicable	70 % paid	30 % under process	31March, 2023	30 % of Payment under process at Collector Office. This land parcel was gifted by her father. Not a Women Headed Household. His husband is the head of the household and have business

9. Monitoring and Evaluation

- 76. Monitoring and evaluation have always been an important aspect of infrastructure projects where land acquisition is involved. It helps in making suitable changes, if required during ARAP implementation, and also to resolve problems faced by the PAPs. Monitoring is the periodical checking of planned activities, which provides midway inputs, facilitates changes, if necessary, and provides feedback to Project Authority for better management of project activities. Evaluation on the other hand assesses whether the activities have achieved the intended goal and objectives. Thus, monitoring and evaluation of Resettlement Action Plan implementation are critical to measuring the project performance and fulfillment of project objectives. Indicators and benchmarks for the achievement of the objectives proposed under the Abbreviated Resettlement Action Plan are:
 - i) **Process indicators:** indicating resettlement-related project inputs and actions, expenditures, staff deployment, consultations, etc.
 - ii) **Output indicators:** indicating results in terms of number of project affected persons assisted, assistance disbursed, training conducted, etc.,
 - iii) Outcome and Impact indicators: Complaints and Grievances received and resolved, impacts on the socio-economic status and livelihood of the project affected persons after ARAP implementation
- 77. The benchmarks and indicators are limited in number and combine quantitative and qualitative types of data. The first two types of indicators, related to process and immediate outputs and results, will be monitored to inform project management about progress and results and to adjust the work performance where necessary if delays or problems arise. Monitoring would be carried out for regular assessment of both processes followed and progress of the ARAP implementation.
- 78. Components of monitoring will include performance monitoring, impact monitoring, and external evaluation. Two broad categories of indicators will be monitored during the project i) input and output indicators and ii) outcome and impact indicators.

9.1. Internal Monitoring

79. As indicated in ESMF, the impact of the subproject on social aspects will be monitored by PMU, where Nodal Officer (PMU)/Social cum Resettlement Expert is the key responsible person to guide and oversee implementation of ARAP at PIU level. The Social Safeguard Officer of PIU, who is responsible for ARAP implementation will assist Nodal Officer (Social cum Resettlement), PMU to carry out the regular monitoring of the social safeguards in the field.

9.2. Methodology for Monitoring:

- 80. The following methodology shall be adopted to monitor the safeguard implementation at the site as well as the overall project.
 - Public consultations will be carried out
 - An observation checklist will be used for assessing eviction and resettlement processes;
 - Grievance appeals will be reviewed and discussed with PAPs about the satisfaction regarding the process; and
 - The Standard of living of the PAPs before and after implementation will be reviewed using baseline information collected earlier.
- 81. PIU will also monitor the following activities:

Table 12: Activities to be monitored

SI. No.	Activity	Indicator
1	Verification exercise	No. of PAPs
2	Consultations	No. of consultations, no. of PAPs attended
3	Training of staff	No. of staff trained
4	Establishment	Staff recruited, equipment purchased, vehicles brought, etc.

82. The following table summarizes internal monitoring.

Table 13: Summary of Internal Monitoring method

	Table I	J. Julilliai	y Oi Illiciliai	Monitoring method
Frequency	To be Prepared by	To be submitted to	Input/ output/ Impact	Key indicators/information to be reported
Monthly/Quarterly	SSO, PIU	SDS, PMU	Process indicators	 Number of staff and agencies involved in ARAP implementation; and status of staff being mobilized. Several consultation meetings were held (PAPs, other stakeholders); Number of women in consultation meetings; Number of field visits. etc. Number and type of grievance received and resolved; Number of complainants moved court. Effectiveness of assistance disbursement (procedures being followed);
			Output indicators	 Land area transferred; Number of people affected Number and type of structures impacted. Status of the demolition of structures and shifting of petty shops. Status of disbursement of R&R assistances (verification of PAPs; preparation of micro plans, approval of

	micro-plans, disbursement of assistance, Number of PAPs received assistance before taking possession of the land, documentation of ARAP implementation (consultation process, distribution of assistance, etc). • PAPs received training on income generations.
Impact	change in income
indicators	asset created

- 83. ARAP implementation will closely be monitored by the PIU on an effective basis for assessing resettlement progress and identifying potential difficulties and problems. The Project Implementation Unit will carry out concurrent monitoring of ARAP implementation through the responsible team staff and prepare monthly/quarterly progress report in terms of physical and financial indicators. Besides, the monitoring process will also look into: the communication and reactions of PAPs; use of grievance procedures; information dissemination to PAPs on benefits; and options and implementation timetable, livelihood, and living standard of PAPs in pre to post-project levels. Report prepared by PIU will be compiled by the PMU on a bi-annual basis for its due submissions to the World Bank.
- 84. **Safeguard Monitoring Plan:** Apart from quarterly/bi-annual reports PMU will prepare a report of the Environment and Social Monitoring in the project district(s) including data and analysis of relevant parameters as prescribed in ESMF.

9.3. External Monitoring

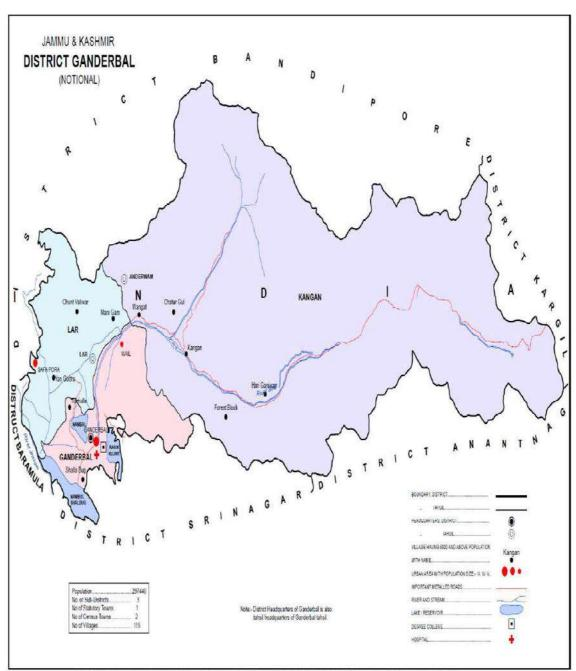
85. Half-yearly monitoring will be done by Technical Assistance and Quality Assurance Consultant (TAQAC). The TAQAC needs to mobilize its Social Safeguards Expert. Non-mobilization of Social Specialist will mpact monitoring of SMP implementation and submission of half-yearly external monitoring reports which is in the scope of TAQAC.

Annexures

Annexure I

/ HITTENVILL

LOCATION OF THE SUBPROJECT BRIDGE



Map showing proposed Wayil Bridge site as Green dot

Annexure II



Government of Jammu & Kashmir

Office of the Executive Engineer (R&B) Division Ganderbal Address: Mini-Secretariat Duderhama Ganderbal Tel No. 0194-2416058 Mail.Address.rnbganderbal@yahoo.com

The Superintending Engineer, (R&B) Circle Ganderbal-Bandipora, H.Q Ganderbal.

No: - EE/R&B/Divn/Gbl/CS/ 9897-98

Dated:-///11/2020

Subject:-

Acquisition of land for construction of Approach road to Wayil Bridge

over Nallah Sind in Estate Wayil and in Estate Manigam District

Ganderbal, regarding authentication thereof.

Reference Your office endorsement No.4448 Dt. 05.11.2020

Madam,

Please refer to the subject captioned above. In this connection, enclosed kindly find herewith the revenue papers of above mentioned bridge approach dully authenticated with reference to the alignment of the bridge approach. Furthermore some portion of the existing road comes in the alignment of the approach on both sides of bridge for which the compensation if any shall be drawn only after title verification by revenue department.

Hence the papers are returned in original after doing the needful as desired. The authentication of the revenue papers is subject to title verification from revenue authorities.

Yours faithfully

(R&B) Division Ganderba

Executiv

Copy to the

01. Assistant Executive Engineer Sub Division Ganderbal for information.

02. Master File/



Government of Jammu & Kashmir

Office of the Deputy Commissioner Ganderbal. Mini Secretariat Ganderbal Fax/ Tele-0194-2416141

The Superintending Engineer (R&B) circle Ganderbal /Bandipora

No: DCG/LAS/20/ F-28/2847-50

Dated: 03 /11/2020

Subject:- Acquisition of land for construction of Approach road to Wayil Bridge over Nallah Sind in Eslate Wayil and in Estate Manigam District Ganderbal, regarding authentication thereof.

Sir,

Kindly find enclosed herewith fresh Shajra & Khasra furnished by Tehsildar Ganderbal and Lar for land measuring 04 Kanal 06 Marla & 7½ Sirsai at village Wayil and land measuring 08 Kanal 07 Marla & 05 Sirsai at village Manigam involved under approach road for Construction of Wayil Bridge along with translated apportionment statement.

In this regard, you are requested to authenticate the revenue papers page wise in token of its correctness in relevance to the site and return to this Collectorate, so that further course of action will be initiated as per land Acquisition Act.

Yours faithfully

Collector Land Acquisition assistant Commissioner (Rev) Ganderbal

1. Executive Engineer (R&B) Division Ganderbal for information.

Guilw3. PA to DC for kind information of Deputy Commissioner Ganderbal

300		-
1	c	>
($\overline{}$

i.e					(5))	
Á	D/o Nazir Ahmad one share from 05 Kanal 12 Marlas, Sidaa S/o Razaq 11 Kanal 02 Marlas, Ghulam Rasool, Ghulam Hassan Ss/o Jabar equal shares 11 Kanal 02 Marlas, Gulla, Hassan Sons equal shares four shares & Mst.	D/o Mst. Fatah equal shares one share, Sidaa S/o Razaq one share, Ghulam Rasool, Ghulam Hassan Ss/o Jabar equal shares, Gulla, Hassan & Mst. Mali one share shareholders		ullah S/o Ghulam Rasool Hafiz R/o Lal bazar 01 Sirsai		0.5	06
797.	Mali D/o Habib one share from 09 Kanal 13 Marlas, Mukhtiar Ahmad, Qaisar Ahmad, Showkat Ahmad sons equal shares six shares,	Ghulam Mohammad S/o Subhan shareholder seller, Gulshan Akhtar W/o Showkat Ahmad Ganai Buyer	485 Min	General Road under occupancy of Government (current General road from Wayiloo Bridge to Manigam By-pass)	00	05	
	Mst. Mahbooba D/o Bashir Ahmad one share from 03 Kanal 14 Marlas, Abdul Majid S/o Abdul Aziz 03 Kanal 06 Marlas, Sana ullah, Abdul Rashid Ss/o Ghulam Ahmad equal shares 11 Kanal 02 Marlas, Ghulam Rasool, Ghulam Hassan Ss/o Ghulam Mohammad equal shares 11 Kanal 02 Marlas, Ghulam Nabi S/o Asad ullah 10 Kanal 06 Marlas Ganai	Sana ullah, Abdul Rashid Ss/o Ghulam Ahmad equal shares 02 Kanal, Ghulam Nabi S/o Asad 03 Kanal 08 Marlas share holders	484	Sana ullah S/o Ghulam Ahmad Ganai	00	00	02
3	Ghulam Mohammad, Habib ullah Sons equal shares four shares, & Mst. Jana D/o Subhan	Self-Cultivation	481 Min	Habib ullah S/o Mohammad Subhan Ganai	00	09	0
	one share, Tanveer Ahmad, Fayaz Ahmad Sons equal shares four shares & Mst. Dilshada D/o Mst. Fatah one share from3 ½ Marlas Gulla, Hassan Sons equal shares four shares & Mst. Mali D/o Habib one share from3 ½ Marlas Ganai	9		General Road under occupancy of Government (current General road from Wayiloo Bridge to Manigam By-pass)	00	04	0
4	Nisar Ahmad son two shares, Mst. Khati, Shafeeqa Ds/o Mahda equal shares two shares from half, Akbar s/o Shaban half Lone	Self-Cultivation	482	Nisar Ahmad S/o Ghulanı Mohi-ud-dir. Lone	00	**************************************	0
15	Seri Sarkar	Sarkar	478 Min	Under occupation of Government (Under construction of Bridge pillar)	01	2,7%	
				Government (Under Ghulam Qadir S/o Khazir Bhat R/o Wayiloo)	01	00	(
		¥		Under occupation of Government (at present Link Road Crusher)	00	08 00 12	(
	6	Sharai Aam	479	Sharai Aam (Entered as per previous Records)	00	09	
		Under occupation of Government 01 Kanal 17 Marlas, Under occupation of	480	Under occupation of Government (at present Link Road Crusher)	00	19	

N


		t	2)		1 2
. 1	Public Works Department 10 Marlas, Under Military Department 01 Kanal	General Road under occupancy of Government (current Link road from Forest Hut to Manigam	01	01	00
71)	Total		08	07	0

	K	M	S		8 .	6	for or sh
Total Land involved: -	08	07	05		l	A 0	r gr w
Proprietary: -	02	18	05		ė	May DY	Lar Xc
State Land: -	05	09	00	8.		102	1 to
			215			The same of	323
						Jac Joseph	
						Tex Curt	Mary of English
					1	- Older	Secretive Division
) P	6 T 4	OF THE SUBJECT OF THE PROPERTY

				1	1	11			<i>u</i>	8	-		(3)
-	194	بال ت	<u>مرتبهٔ</u>	م/بر	٥ نير	ضلع ۸	y. 2	کا مکر ۲	روضع رائبد مخصیل ۵	قبنًدى/مثلقيت/بابت [•]	ب	متخار	ļ
=		حواله		-	220								Ė
•	ر نفیت	انقالات	مطالبة يترتكال ومواء	بيتفعوار	لكان جومزار ماداكرتاب	ري نام.	نبرخر ومعدنام كهيت	وماكراتياتى	نام ما لک کاشتکارمعداحوال	نام ما لک معداحوال	تامونساتي	فمركعانة	نرکیون
77.				0	10%	s /s	Jr. 76		وفوفا المرتبي	م مرا در مراده م	2/3	11.	Inz "
		Sec -	8	T.			مع م		260/			-	
			L	w		ارساب	116		٥	وران معر			
				((000)	الم المرت	K		16 Pare	16		70.	lan
July Sold	دارمار	, ,	¥	رمزنة	'c <u>=</u>	cile	مفلح		Estima				
1000	المالة المالة	130 Kz)	الديم الم	المحددة	والعرا	34 /	19	G.	عنوم بردر ای افت و بخر شعبان و مردمان افغه ساس ندن و فن			ጎንን	-
	0	2	ال ما ك	نور		'c 1	de	,	= 560		X	Pnor	need 11
And all	Service Control	KNOTHER C	المالية	Jahr 1	LL S	لعما	وفع	?	260%	(RAB) Cor	ande	rbal	Division
7	1	A. Barker (B	200	Tries	- date	7 ((ارتعو	انز	Colling of	Sex all		71	3
ý	••	Pai Te		yla	20/1	1	rensit	Sal	10 0 0 v. 60	Com Com	E E	ALD PIBA	AR
~							Dist						1

لع الما منها	<u>ض</u>	بو مخصیل سگاندبس	ﷺ کی کی اوری موضع مرایج بخسره گرداوری موضع مرایج	إنتخار
4 4 0	٦	٣	Y	TI
2.CC	رقبه			
<u>e</u> .			×	
من من التقال التي المنظمة	مر وبر	نام کا شتکار معداحوال	نام مالك معدا حوال	.Z.
Tel Oil	10 10	المانور مرار	3000 311 KI 00 , 201116 mente	T.9
1 204/10	71-	العالم الما الما الما الما الما الما الم	ونيه والعروك السرن في عاطم	
1 = 2011	P -	(كوس سه رساع رد الله وروق	
1000	14 -	1 - 4	د منه والله والل وعلى ولشرو	
	19 11	/	رفان لسرن دي ماه بيوه	
N, 10 who 2156	كولال معالى	/ /	رهے کوس دروق وستاروں	\$4
المولامين و لاسالم	E Jus		مس درمة راهر مامانه ٥-	
su a, wer or me)	21606,		11	
21 price & pres	men	/	//	
من بير منه		فركسك من ونزاله	Dirie we we to	rir
1.1	10 1	की हिंदी के की कि	2,00 m/2,000.	
O PAN		भीत्रित कर्त्य वित्रम	on a colo so o o un	
000	-11- -11-	, ,	- wes	
the training way	LC	المعان انتراء ولا فراسة	10 20 00 Joses 116 mil	5
Con of /	7	deligo del são	1. 1. 1.	714
and a true		गेंड देशकी का रामी		
Study and white cls		ما و في موما و يو		
Krame of hos	WW Eng	100000000000000000000000000000000000000		
The second second	Sub Drive	13/3/		
سريرا بمرا	- 1	عروم فاور واسرائم بدروارس	Ling done . Les ar	YIL.
, in	60	و دالورائم ولموادث ما منو	1./- /- (
Engineer Engineer Day	7	मंतुन्त कं विद्यातिक विद्या	1 1	2
Ganderbal Ganderbal	Jan 1	و مرا و در المرا ما در ما در ما		
Tehsh Dist.		ور مادر المعر محدالم مان	100	
Palwari Matquille	3	(Chi KA so com	Milma	
Serie A. Mal	and the second		NAID	


نبلع گاهري	b	يو مخصيل هما در مو	ا بخسره گرداوری موضع <u>ورک</u>	آم إنتخار
4 4 0	لم	٣	r	1
200	رقبہ			
6 -				
من من من المن المن المن المن المن المن ا	ر ليز	نام كاشتكار معداحوال	نام مالك معداحوال	.Z.
1 / we rive	+ 1	مفوذنوا	رور نوناسين دای در سراله	HZ
1 00 mil ou 2623	rolling		- evic	12
נון ט פישושינע	0/2/1			
The sall se cus silver	sullan!			
سرزم کی و کام کاف رسال	56 B			8
The state of the s	212		V)	
- 2 1/2 1 2 1 1 1 1 1 1 1 1 1 1 1 1 1 1 1	r -	William is count is in	18/2016	19
of le transport is	موا- اجراه	The for promo	7	19
- Company	000000000000000000000000000000000000000	- (2)	2	
1 00 dy 20	2 5	19 2900	ساس سے دھ دخر نم کے سے	ተ c.
· / cos		17.3		
16/2 Ge) on with 2/1		12:20 1 11:2	, ,	
112 / w Lajor	9 4	(en ège, - 16 18 jes	مالوسراء	14
1 010 ses	r -	06308 N. 19 7 30	/	31
		- joi pu		
1 PS Your	11 -	Ely 6 fiel	Lixusas Lyn Cu	1/c
/ Pr your	3.8	0/6 0 0	של אקייכל פשפק אוב	,,,
		91 1 1 1 1	/	
20 50	7	Jesticial del riper	س نع براس کے من سے دورا و ما	W.
h	pu O	1.9	, 0 ,	
() Toy	a no	lala	Λ Λ	
natur Halay	isti	Tensi	, Julyan	
Tehsil	de la		GANDERBAL	
ADW TER	19		DARIOO	- 4
Andrew Control of the second	ON,	Capitalia GANDER	AL IV	1
The state of the s	W. C.	THE BANKS	Executive Eng. Divisive	
**\$ ' ' '	Repl	anderto	Conderpal Construction Division Executive Engineer	
				7.9



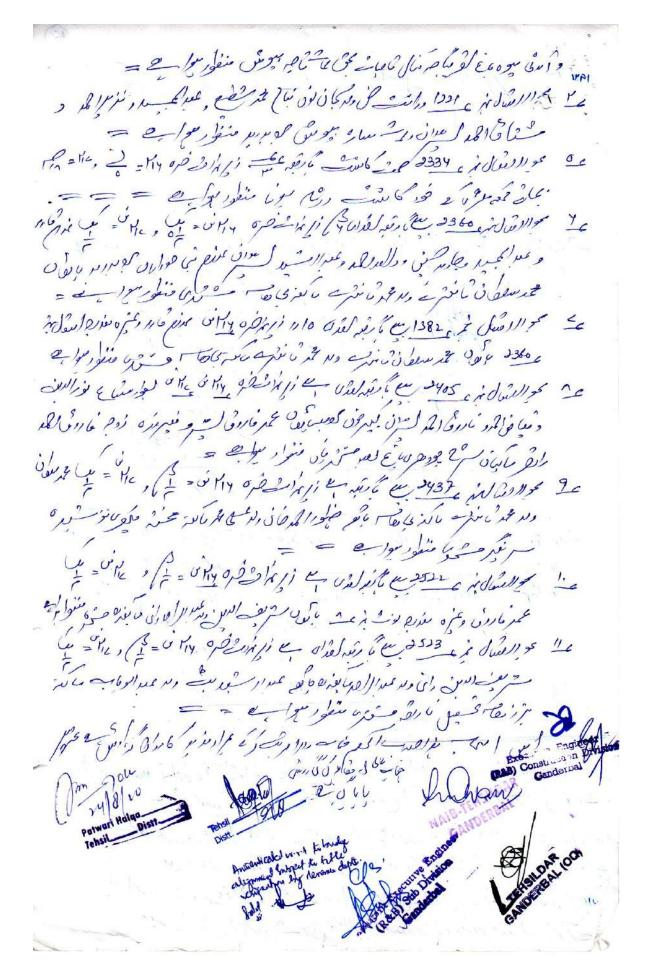
	47	84		
Salar Carter Control of the Control	06	1	So	
HE 3568	4	dis	6	
Polyment Holds Rear Sub Divisit Holds Rear Sub Divis	9 3	60		0
Condendary Polyment Tehrill	ď	1	16	Se of
Polyment Holde	0	dú	26	ci.
The Case	०भ	En	7	9.
Executive B Cande	0)	1	2 شهرى	36.
Construction Division Canderbal	<u>a</u>	di	Som C	bei
The state of the s	1	an	٥	mol (
	1	1	ب عرد و تصنیع	of o
Se S	L	da	60	100
Marie	6	Car		6
- ()	19	,	13	6.3.
	01	, 16		.c. 6

	A succession of the second of		
The state of the s	Same Execute State of the Constitution of the	Organica (De	1 Can C
1 2 2 2 2 2 2 2 2 2 2 2 2 2 2 2 2 2 2 2	thoge	a, a, a,	E. C.
1 1 1 1 1 1 1 1 1 1 1 1 1 1 1 1 1 1 1	12 - Cx C	867 1: - (x1. 86	Clicher &
In Sway	من عافرون من م	in the sain	Mol de por
is in a series	مينوع فور	ock sw.	18 2 100 July 1000 1100 1100 1100 1100 1100 1100 11
124 100) All 100)	منزه المراس من الما ويو ونزم المروث من ما ويو وي ون مان شاه لويد	einiel	March College
7. 2° c.	77	7°.	1. (2)

Test of the second seco		
The state of the s	Start,	ges ges
	(C)	
	Ö	1
20 20 20 = 12 = 12 = 12 = 12 = 12 = 12 =	194 / 14 = 44 / 16 / 16 / 14 = 44 / 16 / 16 / 16 / 16 / 16 / 16 / 16 /	80/4 = 14/2 80/4 = 14/2 12 1/2 = 14/2
Ch 2 = Cx 2 Ch 2 = Cx x & Cx		1 1 1 1 1 1 1 1 1 1 1 1 1 1 1 1 1 1 1
Executive Engineer Division Di	16 igie	Jethicognie
Jan Jan	30697.	19892
J. John	مراهی - میرا اران سی ملاری دو	Ser of the court in the series of the series
77	75.	izo.
3		€° (I)




			<i>k</i> .										R
1946	البث	مرتبه	J.	گا الله	ضلعً	مُنالِ الله	6	بوضع والسكو تخصيل	م عبندی/منحقیت/ بابت [.]	2.	متخار	ļ	
1100	Ĭř	11	1+	9	٨	۷	۲	۵	۴	٣	٢	1	2
- (: :b.	هواله نقالات مرا	مطالبه برشرت الدواء	پرترموار	الكان جوزارها واكرتاب	رين في الم	فمرخره معنام كهيت	وسائل آبياشی	نام ما لک کاشتکار معدا حوال	نام يا لك معدا حوال	المرف ياتي	نبرکھا تد	نرکیون	
	2 1 1 1 1 1 1 1 1 1 1 1 1 1 1 1 1 1 1 1	7 1 3	ا (1600 Sept 100 Sept 10	19 32 00 Jols	11 11 11 11 11 11 11 11 11 11 11 11 11		مَنْ عَمْ مُونِ فَيْ مُونِ فِي مُونِ فَيْ مُونِ مُونِ مُونِ فَيْ مُونِ مُ	ما در		LAT IN	7	
المراع مرام المراع مرام المراع	ر مارر معنفر معاد معاض معاد معاض معاد معاض معاد معاض معاد معاض معاد معاض معاد معاض معاض معاد معاض معاد معاض معاد معاض معاد معاض معاد معاض معاد معاد معاض معاد معاض معاد معاض معاد معاض معاد معاض معاد معاض معاد معاض معام معاد معاض معام معاض معام معاض معام معاض معام معام معاض معام معام معام معام معام معام معام معام	ر المراقة		100000000000000000000000000000000000000	الم	من م		ورزن که م من مین رود فرد در عدد ان کا میوش در عدد ان کا میران کا در میران کا میران کا کا میران کا در میران کا میران کا کا میران کا در میران کا کا میران کا کا میران کا در میران کا کا میران کا کا میران کا کا میران کا کا کا میران کا	مولانساليم ع مودد	1	2,4	P-3	

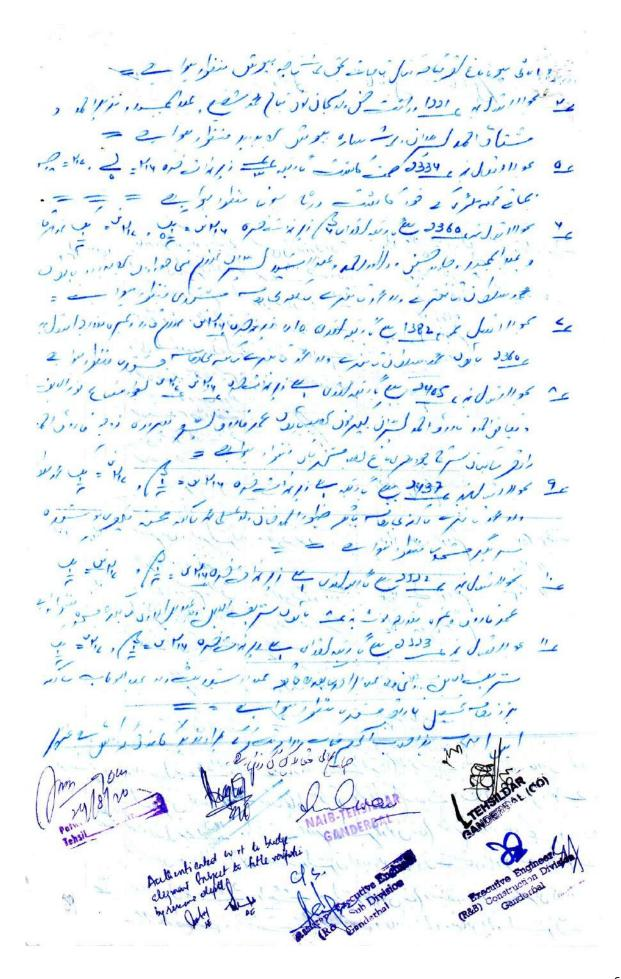


Control of the state of the sta	The sail sail of the sail of t	May be be	1 1 1 1 1 1 1 1 1 1 1 1 1 1 1 1 1 1 1	C'
10 1 1 1 1 1 1 1 1 1 1 1 1 1 1 1 1 1 1	1		111	on the Ma
100 1 1 1 1 1 1 1 1 1 1 1 1 1 1 1 1 1 1	5 16 J	11 - 1 - 1 - 1 - 1 - 1 - 1 - 1 - 1 - 1	0) je 12, 9	Solokon
holman	in signi	mericani.	Projetol.	il di palio
Con the second	ميور دو	ous's	Work with	ion
Ally, Johnson	منزمز فی بروی که صلی منزمز فی بروی ک دایگه میرس می ساده نو میرس می ساده نو	میر کورون و کریده می می کاری کاری و می میری کاری کاری و میری کاری کاری کاری کاری کاری کاری کاری ک	Stolerafi	The contract
جَر م. م. د.	± €.	. ، کرد. کرد.	5.	6.

The state of the s	10 10 10 10 10 10 10 10 10 10 10 10 10 1	
The state of the s	Jac's	31.50
0	0	
	9	6
2	0	,
2 x 2 = 2 /2 X X X X X X X X X X X X X X X X X	146/ 1/2 = 1/2 1/2 1/2 1/2 1/2 1/2 1/2 1/2 1/2 1/2	14 - 14 - 14 - 1 - 1 - 1 - 1 - 1 - 1 - 1
the Closer	16 min	Seliniodine in the series of t
1 1/2	Je China	Jesse Jesse
Executive Engineer of Construction Division Construction Division (Canderban)	مردی می	Stropist of
Day Day	77.	acc.
3	32	ے ح



	la.	1-4										(30	4
	1942	-10 -10	بيمال	100	1/10	ú 6°	ضلع ملع	مارسال-	6	وضع والبلح تخصيل	م عبندی/تحقیت/بابت^	2	نتخار	'I
	١٣	11		11	10	9	٨	4	٧	۵	ρ	٣	r	1
		ياله لات	انقا	25		45		ıļ.						
•	المالية المالية	~ ;	۲.	مطالبه يتفريح بال ومواه	راهمه اراه اراه	الكان جوزارماداكرتا	كري بيزية	نبرخره معدنا مكمية	ري المالي الم	نام ما لک کاشتگار معداحوال	نام ما لک معداحوال	عاطرف ياتي	فبركعان	نمرکیون
	0	ارام		70	ري	Si	-cy	Ma		سیان سرم لو	کارر در لو ماه رنبه و	14	سار	7
			90	14	6	ال در	ر در در			مرع <u>۱۲۷</u> هـ زمارد	اور کی سرن نه ماط			
			,,			יטיק	الم			مورد ك از اوا	م نظر وند و الدوكن			4
					1	מקייי	٦-			= 10° 110	وعلى وكشيدورت ف كسال			
								in.		رسار سے حوزان-	دى مى ساج بىرى رئىم كى دونق رىشا دولا			
							7			//	المناح مردادالف	ď		
										11	-000 m			
		15					Cirl	3 6		7	مرزن لعدة			
	1	Sa 10	5pe	-		000	ע יי	17		مقرد في	عنوني كدارات		742	91
			u,				10	111		<i>J</i> 3,	של לפינונו לפם		_	
		11 1	2			الريم	ہے ر	K4		मां के के के	ورلان رويم ولئ		n's	
					1	المراء	Fin	ML		ر فورم عمر معلى.	المسركان كه مدرم			
					W	_	- (,	2		0 / 4 ' 2	-000 W 000 - 00			
						-		6		ورزن که ر				
-				-		_	140	بهم	1		مران اور			
L	21	116	المر	w.	ال	0	دلجامرة	Mi	2	who we	والاسكاني كالالا	-	ا د	يو ط
-2	-	الراد	ي ر	· R	0	0	إس	Bes	id	تساعالى ببوش	السائل كوس ال-	,	-	
1,6	, 4	4	عبر	1	إمار	in	100	بربوز	3	ال ت عنون ك	1679 Ex July	7	-	
2	191)	عومنه	4	פרע	v.	-1	4,0	س	w	12 2	سعن م دلاور ا	,		
.,,1	له م	اران	20	11/	إبل	بقر	بالمرا	راون	4/	المائت المات	2060 (1/2/1/2010	1	=	學
(ジ	12	1	1	ينو	ا دمع	210	16,	ن	فأ في الراله	Puis reduce		1	*



					/						(21	
	194	بال	<u>ر</u> کرتههٔ	1/2	ه مناس	ضلع	J.	ما مثر	يوضع م ^{ا ك} يو يخصيلً	ر دبندی/محقیت/ بابت ^م	بيما	نتخار	Ţ
	١٣	11	11	1+	9	٨	4	4	۵	٣	٣	۲	1
(#)	كفيت	حواله انقالات بدر	مطالبه بتشريكال دمواء	پریشموار	لكان بحزارهاداكرة	رتبهتيرتم	فبرخره معدنام كهيت	وماكلآبياشى	نام ما لكسكاشتكارمعداحوال	نام ما لك معداحوال	3-46-12	نبركعاند	نمرکيون
		- 2		de de	10%	i Ir	Jr. 76		فيزة الماينية	ماملات وصد دسرم رندمزدی -	الم	11.	Inz
						ما برا درماید	قطع الم		2601	31.5			
		-	_	INT			ملح		•	الله والمالي			
				, in	The sale	د م م م م م م م م م م م م	K		16 pre	16		20.	lon
			•	tipp.	3	4.60	ميليم الم		عنوي دران كا			144	
			ld	L	ولار	ے عن	rig		و فرانسان وروسان		Ť	3	, 4
Die Brit	entrut manit junio	Swale of the same	45	uple.	رمزر	۱۰ عنم	مله		260%				1,
4	Y	South Comments	Par B	Gand	PE DING	ion of the second	مرد م	20	-	ران لوت (R&B)	cuti Cons	re E truc	ngineri ion Division
ы 6	•	Tehs.	an arial	So a a bis	w of		Tehsil_ Distt	al al	1 2 20 1 1 1 1 1 1 1 1 1 1 1 1 1 1 1 1 1	Luduan B-TEMSHIDAR	1	HS HS	LDAR AL (OO)

Joi 6	نىلع سۇ	6	بو مخصیل سمارسر	ﷺ بخسره گرداوری موضع ماری	انتخا
Z 7	۵	۴	٣	r	1
in the second		رقبه			
من و گان انتظال ت کام ن و گان کام د ن و گان	وتمزين	مل ولا		نام مالک معداحوال	.Z.
ارر	1/1/	10 10	بان ما ماند	سىن دىد كادر ١١١ مق ، كادر در لسويله	F.9
(ca)	יוטיין ויטיין	1 1 1	12 per, 4 120 - 419	وند واور وکی استون نمه ماط محاسد مع و مدی و نیر درده و نید و بی واقی و کی و اسرو	
وران ساررا	156	19 اا مولالعالمة		رف ك المرن رود من رود م	
الله من الله الله الله الله الله الله الله الل	ا لا الا مراساء مراساء	ر فادوق ال		ميد دون راهر مدن ٥-	ı.
1 1	مرثر	10 1	فور کا مدے میں ونزالہ دور بائر مل الحالی الحد مزار فور من ما کا الحد	م من افرالمه لسن ودك . سرو سو من دن تر من	Ker
1 "	فالمراب	+ (مرسون ما سرم الا فراس ما	عدر فرور مرور مرور مرور مرور مرد	P14
			مادد محدّ بعرى و شره		
/ pi	مزنره	+ 1	منوع ما در الم د	سران در المرابع	H _L
PROTECTION OF THE PROTECTION O	Austra Co	A DO	مزر بی به ن کورساو ن فرسه او ن فرسه	CRANDERDAL GANDERDAL	

	J.	ملع گار	5	Ç	يو مخصيل ما مذمور	ر کار کار کار کار کار کار کار کار کار کا	﴾ اِنتخار
	FY	۵	1	·	٣	Y	1
	زكة	,	-	رق			
	6 .						
	() [E. C.	ين نوي	4	كال	نام كاشتكار معداحوال	نام مالك معداحوال	.y.
1	1 1	مؤندم مي	1	,	مفوذنوا	سرمفادين مديدال	HZ
م ب	مع ، زيد ليا	2625	ida	אנוני		- civil	112
10,0	ر بعناد بو	المن	0,	Pili		* *	
-601	wen, ee	با و عد	(1,0)	مدر			
July !	عرا مروع	الرزعاء	مر	0			
	~ ()	_	2,	-		- = = i	
		6 21.			مفوخ الرسيبان رد دفاريان		
	/	אַפּער "	-		- Justiano	1,6 20	19
. 670	1-670	200); , , , ,	7#3	
19/201	196 30 0	رهد على الم			1.3	Trapio es es ince	rc.
al 30,	1019 P	() () ()	21.0	220	19 200	TIMPIONE ",	
	W. A.	2	~		10 0 1		
PA	Ball ?		-		مفرد روا ما مودس	مالوشراء	r.
Yr.	/ 3	الريا	9	٢	36301 Kg 12		
ar 12	/ r:	00,00	-	-	- (2)		9
	a 18	5,00			SI		
	//	Jes	"	-	Sign of best	Lixuses 2 your	1/2
	at a			-	link 6	a .	
L.			18	<u></u>	91. 1011.11	0, 110	,
* * * * * * * * * * * * * * * * * * *	0	30.		6	Jaha 216 116	ي عوالم الله الله على الرارية	
VG		m S	104	-	N a		
t _e	(and	WENT ON	Disit-	3	July July	war	Bo.
	teh	sil	i.		Tehsil NAIB-	DERSAL CAROLEREAL (OC)	
		3	e to	brulg	C4504	SEHS REAL	
2 8	Authention	myest	to to	He	.	GAN	
	Verifient	in by s	inem	e ay		20	
	antal					Executive Engineer Construction Division	
	Amit					Ganderbal	,
					5,61,01	W (1	116





OFFICE OF THE TEHSILDAR I

The Collector Land Acquisition,

Ganderbal.

No: - 409 /08/7L Dated: - 10 / 10 / 2020 Subject: Acquisition of land for construction of Wayil Bridge Ganderba World Bank Funded JTFRP in estate Wayil and Manigam District Ganderbal

Sir,

Kindly refer your office letter no. DCG/LAS/20/2488-91/28 Dated: 30-07-2020 the shajra Khasra in triplicate of land for construction of Wayii Bridge Ganderbal in estate Manigam is enclosed. Hence submitted for favour of further necessary action.

Enclosed (47) Leaves

yours Faithfully



NO 178 MM gen 22 David - 03-10-2020.

Submitted in original to the tensolder Low with the Reguest that The Shapen and lenarra and a detailed report prepared by paturani concerned vis Inclosed for forther ma

01

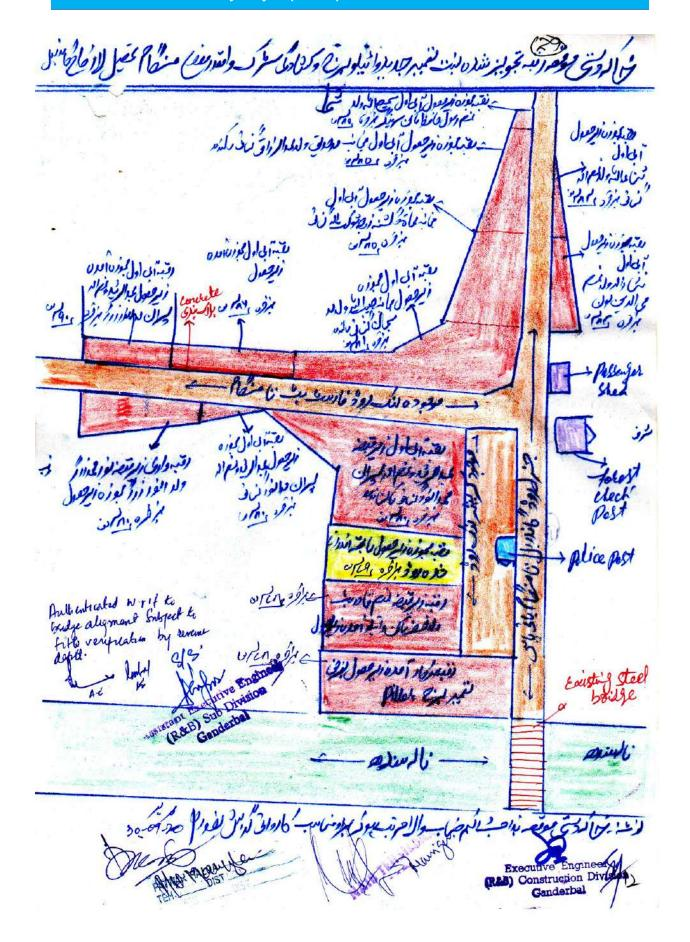
عران الا أموه اران ميدان كار عاب كالوي المهاي Meansting of the 20-97-100 in Deallastobuse 9/08-118+ y land for Construction of wager bridge Character!

when world lank unded Trup in estate

wager bistrict Charactery 11-211-15-13 مالان الراف الرازي المالية وي المراب المردب بالمراح كم من مراف الد هندال و بيرنى بالروه م الام مران في الدي الروه مي المران في الدي وي المران المران المران (المون المون المران (المون المون المران (المون المون (المون المون الم ان وقع المرون : ٤ الأنك اولود المالان الدي الدويع الرائدة miserial for appointion is sa the back at allique at unique our wallah kins الإيان و الماري من الماري الله المارية 03

r e E				- win	
Authoritical ad bury Bulymout Embred & By havenue July 18 By havenue July 18 By havenue July 18	454		من روش ریمزی ار فلیکویس می ویش ریمزی از میلی کاری می می روشاری کاری کاری می می روشاری کاری کاری کاری می می روشاری کاری کاری کاری کاری کاری کاری کاری ک		
Surper to the vent	11		0 12 0 12 12 12 12 12 12 12 12 12 12 12 12 12	C Je wee	
the your	MA		10 10 10 10 10 10 10 10 10 10 10 10 10 1	36	2) of 100 graph
C. C.	New		8 2 0 g / 6 6 81		C
	0	0	0	ic.	1 1 Jus
Condition &	V /	1/	2	7	- Co.
2		>	12	1年到代の	1
	_		,	6	~ C.
S S S S S S S S S S S S S S S S S S S	\	1	ľ	1/E	S x
The state of the s	9	9	9	7	ري واحت
See See	0	0	8	rê ligh	ور المراس المراج المراج
30:100			1	The said of the said	2 26/2
See Ville				-	23,
18 10	(CE	£	7	Chy of	'he
Bright Control Color Control	all a	7	-	1 diament	is (Ex
	57	1	1	S. 18.	12 Je
Side of the	(W)-	7		~ (روران ما موه اوره الرام ل دي) موران ما موران ماليتي
Canderbal	10051	>	2	2.	Chees Chees
Executive Engineer Ganderbal	-	7	8	نال الم	Const.
12 18	(),°		EN EN	2) 600	
B C	Ce'		0	7.31	7

		12h												wither Mys the iss in
The state of the s	2000	(Soll may	K1 7	1 12	-	1	7	1	1 19	•		Cher 3	offin	رور وري فريراط مراد بي وكه
And Reader of the State of the	Cigolatio sor	~	7	0	1 2 -	7	n h	ĭ	pu , ,	۰ <u>۲</u>	ਹ ।	o dis Euro	Ge) brailed	GOCHERAL 50 C
Constitute of the state of the	10 5 0 0 0 0 0 0 0 0 0 0 0 0 0 0 0 0 0 0	^	1	1	7	(1	モリ	1. P	1	- p	20 %	Signification of the state of t	no interestina
Executive Construc	Br Cris Vies	UI.	7	19 0 1	>	7	7 1 1	1 P	10 2 1	7	1 12 1	JO 015	20 3/ - 19 0 0	تعفیرات با مزام
nion Division	1/2	e [p. 09	Ky 08	40 04	5× 06	Nr 05	N 04	Nº 03	40 67	Kr of	g'/	30	Jan





-in	Tia			1	شا۔		11	(1. 20 de se	3)	تعبد	2 .	ي. چ
	نبیرال ۱۲	1	10	9	^	4	7	و <u>ن جوا ا حيل</u> ه	ی/ملحقیت/ بابت ^م	٣	۲	1
كيفيت	جواله انقالات	مطالبه بتشرئ بال ومواء	ريشموار	لگان جومزار مادا كرتاب	رتباتيرحم	فرفره معنام كميت	وماكرة بياقى	نام ما لكسكاشتكارمعداحوال	نام ما لك معدا حوال			
- 4	11 14 W		-12	ئى رى رى	12/10	2		وقود کا درب	تارا ایرلیدودی و می این این این این این این این این این ای	7	ZK	7
•	" (4)	-	ن ا	138	ا ا ا	2		からずっ	فعب لون ما تا تده المن الردجيب الدّر المن حريبر بروارد: المن جريب أو يو عال وفي في الرد	1	III	142
Ger	On Sand	ones day	90						ر الريارة ليان كر الرياره بي ارق برياة المرياره بي الرياء المري الديمان المري الديمان الديم الدورات إله الديم الدورات إله الديم الدورات اله الديم الريادة كل	0,		
		٠	n			N			19 19 18 19 18 19 19 19 19 19 19 19 19 19 19 19 19 19			
XXX						1	118	Sie Sie	to heated wet to he	de al	7	Division 7

Cin-19		•		②	33		,	
مرتبهال	"كانوبر	ضلع_	ענ	منع منیا مخصیل	ی/مکھیت/بابت مو	تمعبند	اب	إنتخ
	1- 9	٨	4	0	۲	٣	٢	_
عواله انقالات مربر المانية	لگان چودارمادا کرتا ہے پرند معموار سند میری مار	دنينيرم	فرفره معنام کمیت	ما نام الك كاشتكارمعا حوال	نام ما لك معداحوال			_
から (を)	- 116	n /	7,	درالولان وکد محدل فالق ماند بره محدمل وجم کردها ه ادا برادر کردارل نبادله ادا برادر کردارل نبادله ظهروالد کهال و مها ۵ شکید و ستفریه دانی توان و شکید و ستفریه دانی توان و شکید و ستفریه دانی توان و شکیم وقد گردار مال الحال محلم فرد و کرد می ک	יקלי ליני ליני ל יני ליני ליני ליני ילת צי נוון ות			140
Autoriodes with the adjunct Support Support Support to his	helic la veryada	ST XX SAME	The state of the s	الرام الى والمراه الرام المرام المرا	الاد جما وتمبر لبرقار المرافعة المرافع	outive	Eng	nee M

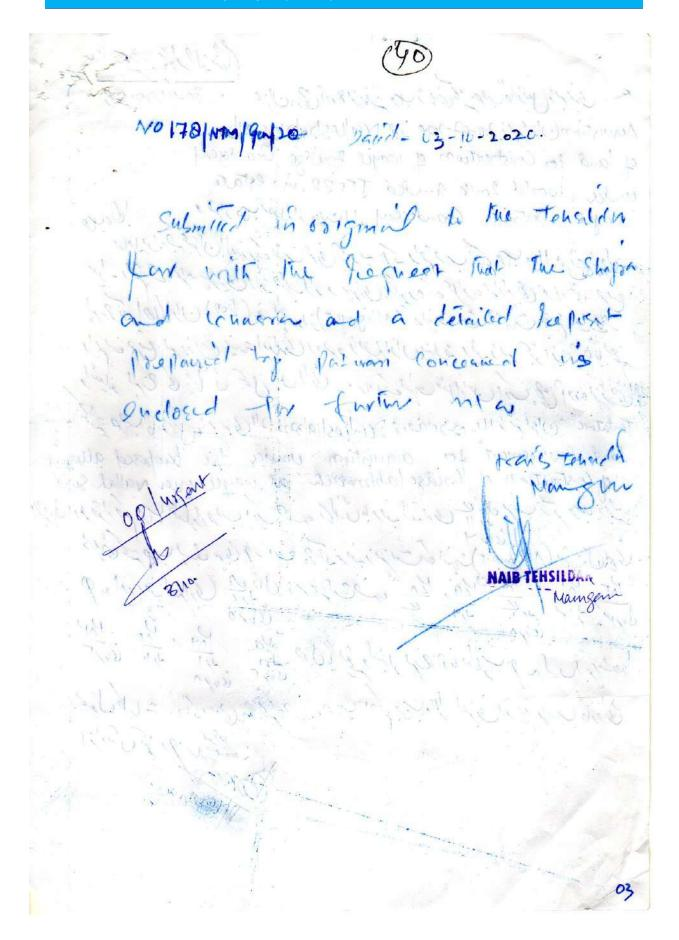
۳	بال- ۱۲		11	1+	9	<u>ضلع</u> ^	4	Y	۵	ری/متحقیت/ بابت ^م	٣	٢	1
): -	حواله قالات	DI DI	مطالبه يتفرج مال ومواء	پریشموار	£41140 133	تبيير	فبرخره معنام كميت	داكرائياتى			المرفيق	نبركعانة	ئىر ھيون
	~.		100				.Z.	2,	ام الك كاشكارمعا حوال م	نام ما لك معداحوال	-4		
4	*	er	-	-	فارل	14	I,		طرية الريان والرية الرواب كامة بخر إلا الحدوال	الدلان و مودس		IIIA	-
7		K							האולה יפני לו ליולנות	2000			
	Control of the last	6.						(مبادله الار قال مبارون وعلم منبی کیدان و مهمای	Quipile 3			
	1 14.	1							وير بروليد الا	2019 -S(1)			
	11 K	עו							والى داد كرد شراشياداً ولانده	دور الة كال ك			
	11 14	1.4							7. 12000	المرائع قار و- رياة			1
77.0						~	i di		ولد علم الدي في في و	جاند برع ور راه بال	-		HE .
									المع الانوزورنور	ميكو دو لي والنويرال			1
								- 3	/	وفيافي الدلال كد			
									الدفان الدمانات	861-318-178			
									الروالد الشيال	الكاده ورز لذيران	-		1
								1	ر بارگان می ویا تیمین ج				
		are)							ر دو جرم الدين ماله	رزان عند والمرادر	1		
			19						2 (1111/2)				
									ر طبیع (اور تعییف ایر قال	اله المراجع المراجع			
									ولك مرة عدد ال دويخر	(do 800) -3 19			
	6		10		-	0			Just 2015 30 20 20 10	ورز جرب بري دولي		114	
L	e n	7	, ,	J,	161	(2)	16.	(ניל יגופון ניניון	2/20,2/13,		1	- 20
ent	Shiper	t	t 60	le str	kabi				الم ومنفرة الداللفة	وعرأت المراكان ك	1	le l'	
	Pulu	1	d	2,	. 9	en l	Dock		والمعلم الدكة كالعاف	11. 8. 6. JA			
			X	3	ecuti	Livinia		1	ر كورالال بالفيال الور	En 3 -13			

111	IF	11	10	9	۸	4	4	۵	.ی/ملحقیت/ بابت ^م	٣	٢	1
كفيت	حواله انقالات مدن	مطالبة توتكال ومواء	پرتنسموار	今からかれかれいめ	دتبيتيم	نبرفره معنام كميت	دماكرآبياش	نام ما لك كاشتكار معدا حوال	نام ما لك معدا حوال	نامرفسايق	نمركان	نرکیون
			- (1160 - 12 - 12 - 12 - 12 - 12 - 12 - 12 - 1	E < > 1/1	ス。		علم فردجیب الدّ اِن رجانه دختر کمان دستوبر اکردخای ایرای ر ماطر کو برابر بری و ماطر کو برابر بری و رسول دهس لران جهاد رسول دهس لران جهاد یکی و گورامان	ر فنزاال وظهرا لورشرد لبان علم الدكه بوابو علم رسول ومع كندن لبان علم فهم منح ولو اسر والترد على ما عله *			140
	ė, Kr		- 1	ا ان ان ا	14	700		على تركد مج مان كودار ما فع قلش الأوروب مثركت الدُّنائي مكذه مشركت الدُّنائي مكذه			hv	•
	党战			ار پخم	برا أد	Zo		عمدم دسمل ولدجهاد فرواد بانع سملی الدّ وله عمدم درگر ما فيط ماكر والهما دار سرقوليد منت بيد			14	
ation of the state of	the site of the state of the st	LE STONE	* · · · · · · · · · · · · · · · · · · ·	ى اول دىن	1000	Kr.		شناان وقربالوشد کران فلم اید کر بوا برهی و فلم بنی ولدامری هداران			11/2	

ır	ır	- 11	1•	9	Ň	4	7	۵		٣	٢	i
كيفيت	حوالباشقالاات	مطالبة تشريكال وموأ	يرور تسموار	لكان جومزارعداداكرتا ب	المنب القائد	نام خرومعه کھیت	وسائل آبياشی	نام کاشتکار معدا حوال	نام ما لک معداحوال	نامرنايى	ناج کھانا	تمبركيون
المرفع معالم مول	1.2.6914 132/ Fior		1	-	بألا	弘		פרט ניקני	عدم اله وعبد الرسيم كال النور در كرسها نده كو برابر	47.10	多	L.T
•	THE REAL PROPERTY.	-	. (133	29	THE TIES		16,	ري سرفاد دولتمنار	,	THE	NYM
		-	-1	رون	77	1/2 / N	9	منبونه في ببول		-	TAGL	
				To Mark	s Big	129	<i>ل</i> د ا	دوری ارجه دو موادی دک مثاره عام			914	
e a					北	رقلع	eng t	میذان کانته	- W. W.			
			رمر المحادث	2 }	ליו ע	1.2	עלוני	مذيه كاردائ	میذان کیون ی هذا فزار سی بمراد	12.	ا لفنا	و ا
7	Continue to the continue to th	30	A.	TOY.	Mari	ar		CIRCLE VIEWS				

,	(3)		(33)	
طام ال	قتلع	ا معیل (ار	ابخسره گرداوری موضع	إنتخ
4 80 4	رقبه ۵	r	r	
e .	7			
الله الله الله الله الله الله الله الله		نام كاشتكار معداحوال	نام مالك معداحوال	.Z.
- / 20	19 F	2132	رفاد	12g
180	in n	متبوه رسواری و الم دبیرک دوکس ۱۱ کیروقی دایری دک	الماراد	以
1 80 6	10 p	ورويش ال	علم الرومرالوسكيد ليان الود وركر كو برابر سه ركان ه ما في برسرد	Pr. 914 13.6 France 1137
ره ایم ایم ایم در این از این این ایم در این	20 20 21 1 1 1 1 1 1 1 1 1 1 1 1 1 1 1 1	بیمان داروزای و همن دار جهادی برابر حدد اران = م	محمد کان و حرده کوان درای کو مزامر طا که سه درمهل دهسن کران جرار کو مزامر بهی و گله م حسن کران دیمای عالی خالنین در تربیب کور مزامر اس کریه مزای مران مذاه	No.
رئی سائل از از از این بن) رائی سائل از از این بن) رائی از از از این بن) رائی از	1 - 1 - 1 - 1 - 1 - 1 - 1 - 1 - 1 - 1 -	Executive Eng.nee (Construction Div Ganderbel	Autentiales with the state of t	Lidge file verifieth

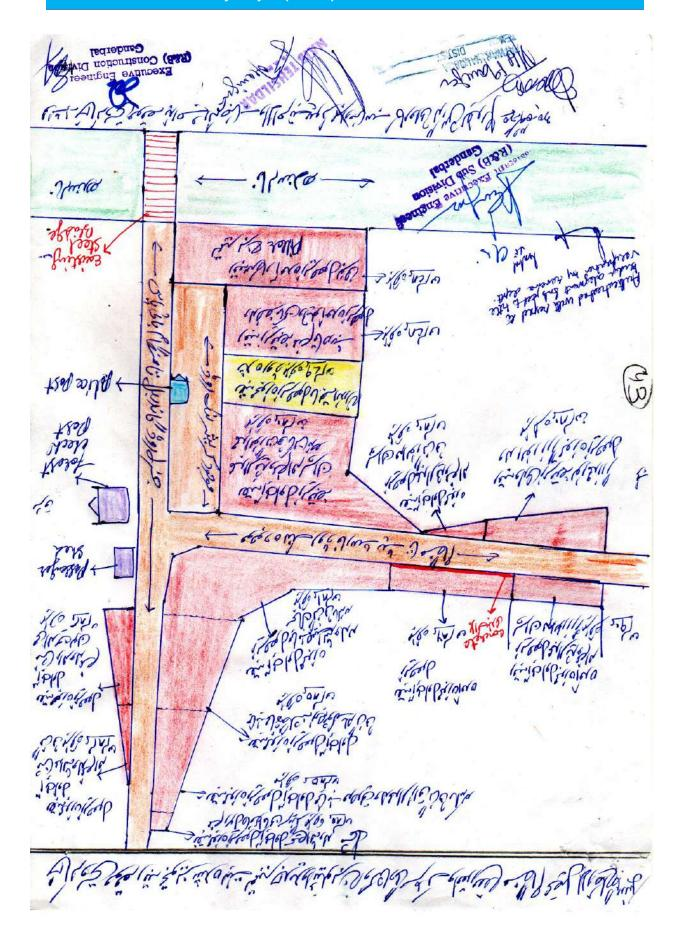
	1						30	
·	ال و	يا بذر	2_(ضلع		يفا مخصيل لار	اب خسره گرداوری موضع <u>"</u>	إنتخ
4	K.F.	1	۵	1	j)			
	-	6		~	"			
نظ: ا	انتقال ت	Ç.	ر. مرکب	4	كال	نام كاشتكار معداحوال	نام مالك معداحوال	.X.
	1	4-20	أىادل	1.	1	Perduis .	یاسمین جان دوجه موارد الدین ماکمنه تحکیمی فرد سر میرار	Thy 4
	/	921:	أىالم	"	1	الود ما دران	سروت فيط ولد فن إلى التركيخة ماكن لعل بازاد سرينكر	The state of the s
	1	130	الحاول		1	हिर्वाहरू	سَنْ فِهَ لِهِ اللهِ وَ يَرْعُلُمُ وَمِلُ منطو ماكر ضعَ لل سرتثير	アメギ
	1	e il	أىاوا	*	1	ב באותה ב	غلم الدولد مجد فال عرفي مك كو منر كامزين	双
	1	1	لحاول		_	عبدالرسي والمعمالة ليان فخد و	الورولدى درزرسالناه	19.
120 000 000 000 000 000 000 000 000 000	1000	المالة المالة	ما مرح الرار الرار	9 60000	المع المع المع المع المع المع المع المع	ر کمن ولدارهان درج در که گهاشت رزای دیمال ایان معلم گنامی دکه رزده که را بر	2 16,000	FALL YEA
	4	10 00 00 00 00 00 00 00 00 00 00 00 00 0	700	S. S	JAN.	איר ענט לנייני לנייני	یا گفتل کواروک هذا و وار می نظامه	نزش ا
		P			RAD)	curive Engineer Construction Division Canderbel	And subteal de signed to the substance of the substance o	V and

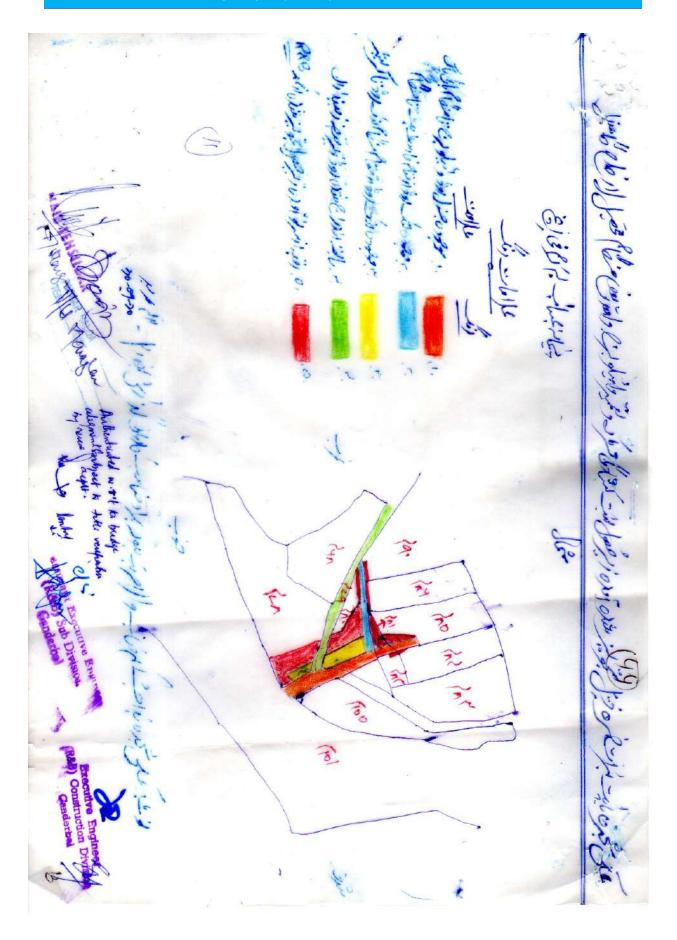


يريم الالوثقا عنوان. في أحده از رفيه ما ويني عراجها كالدنس وبرفري Acaustion () 30-07-200 1,8 DCG (LAS/DO) 2488-91/28 of land for Construction of wayie bridge Grandown ما در مراج عموال العدرك ونهاع في كوريه وكد رافي ومها العرف والا في في كوار سرا - رام كسير و وزاى الف هو الده و وزاى بناكوره كواله على عرور على عرور كالم gold in it child (Alliament) i los il all in 1900 رام من موقع مرمزيع مينة امزارى دورو وسرداران مناهة مفرونير جو وزماره كالعيث ساد درن کی جائ علی میں لاق - معامد کرنے عبراری ایک چی آمده از کرنی او Tentative Offer: 14-02-2019/20 Decylcas/19/2022-24 Gpg. Unilles -56 land requirement for auruistion under the proposed allegant of Construction of bridge approprial at waight over Nallah Surge Sir wife of the proposed allegant over Nallah Surge (Sp. V.) in Sir with Sir with a surge over Nallah Surge (Sp. V.) in (Allegant) in Sir in si 169, Ken ejec Pops Uby (6,12 20,1) Di

	Careffer Masses >	Bit Chindid	July 100	a do fine for	10 12 14 12 12 12 10 0		The Contract		Bacin " "
	0 1 1	> -			010	1. 20 P. 130	100	2) 8/2/100	من كالله
The state of the s	0 0	3			2	Cor of the	8	16.00.21	Emilia,
Andrew Frances	166				- 4	150	de Con Sie	75	16.6 1 Kill 6 12
The street of th	H (JM) - (JE)				7	JU 64	inis origina	لقصيل رفه مولين	Ensidential institution
Condectal Results Engineer	7				1 B Ch	4 Jil 4	Diraje? ite	ives	بملين الديار الدين و
Engines Div	6/			¥	0		· nr		5

	.7/	3/2		* 1	5			***	**		7	2	8.1	Single Was
Homogod States		ollow.	1		· · · · · · · · · · · · · · · · · · ·	1	1 × €		ga-X		· ·	. Com		الفروجة وأمدادي ما
	Jegge States	63	K	× ,	1	7	1		-,		· · ·	198	asphi	Sec of Sugar
Sulface of the sulfac	o Cinh		7	0 7	11 2	1	4	1	10 E	<u>-</u> /⁄	5	4 00	frailed.	ENSI DR
thated wort to be the ventor	Je Stay	0	7	>	i	7	P	1	>	1	1	Com	de	1086 (12) a
handy aliques	'F.	1	-	-	7	1	Ţ	デセ	: 	2	·	7	360	S. M.
of and	6	>	1	1	1	ſ	1	1	F	,	P	dú	15.76	12/2
Stab Divisions	13		>	, ia		7	7	7:	6	2	-	15	ist in	J. C.
Execut (NAB) Con	Join's &		7	0	>	1	-	1	7	7	2	di	S. S	5.
Executive Engineed (R&B) Construction Division Ganderbal	1.	0.	ig.	124	20	ススマ	22	2	š	129	Ken	9	م في	ن سراتش
8	te.	Signal Inc., is	9	80	2	06	-	40	60	9	0	نو	SI.	· E





11	11%	11	10	9	٨	4	4	۵	r	٣	۲	1
كنين	حواله انقالات	مطالبة يشركال ومواء	پريد موار	لكان يحزار اداكرة ب	دتبيتيم	فبرخره معنام كميت	وسأكرآ بياشى	ئام ما لك كاشتكار معدا حوال	نام ما لك معداحوال	المرفسايق	فبركعان	أنرجين
(6	11/10 11/1			المجارية	Par	7		و المحادث المائية	نتارالدلدردوكوسو مهاه تا لمي وشفيض زفتران ميره كه برابر دوكوسرركفن كبير وكرستمهان		124	19
	p Kox 1	-	15 m	Wi ng	41	\(\)		2年かりラコ	فه بال سامانه	1	1117	Hu
									برابر یما روب میمای رکشاره دکنه میمایخ اکم مای روبرام			
white when	Bulger 10	to to	0	Kr	Copi	ve En	ana a		مره وکرورای ایس الکروس کیال محد مرا بر جا رائی و مرا کا ماکی داری بر مرا کا ماکی داری برا مرای ماکی داری	,		

11	- 11	11	10	9	٨	4	4	۵	ی/ملحقیت/ بابت ^م	٣	٢	I
كفيت	عواله نقالات م	مطالبه برخرت ال دواء	ير معوار	نگان جورار مادا کرتا ہے	الذبقيرم	فرفره معنامكيت	دمائلة باقى	نام ما لکسکاشتکارمعدا حوال	نام ما لك معدا حوال	ابرنديق	_	
	对 阿 阿 阿 阿 阿 阿 阿 阿 阿 阿 阿 阿 阿 阿 阿 阿 阿 阿 阿	4	_	1,16	Son I	な		عبرانرلی وکرمرک فالق کفف وفی شدیع که درمیاه جاند رسوه عبدان دویم کشر کبار رفض کی درکول نبادله معلید و شفیصر داندای و منجا در گرهدزگان و منها دله گرهدزگان با مقال منجا دله گرهدزگان با مقال منجا دله گرهدزگان با مقال منجوی ماکرته کونه را کا منظ مروی	فالق کی وقردهٔ فلی رومهاهٔ جانه بهیمه طراله جیمه طاکنین ماهٔ حلیمه طاکنین زفتر ومرکه ومهاهٔ شمنی دمره ملطان کی طرابه مین کوس اروهاهٔ طرابه مین کوس اروهاهٔ	7	רווו	170
- 9	11 K	Ty in the total to	de de la		The state of the s	Engin		عبرالركن وارده مرزرج هارته مزردال حردال مرادك دهندگان ارترائ مرادك رهن گان الجان مرادك رهن گان الجان مراج خان مندم اول های مشوده گردین وارد فای مشوده گردین وارد فای مشوده گردین وارد	فارج ولبرايروا	5 3 0 0 5 30 0 5 5 5 6 5 6 5 6 5 6 5 6 5 6 5 6 5 6	lijk	

۳	- 11	r	11	10	9	۸	4	4	۵	ری/ملحقیت/ بابت ^م م	٣	٢	1
كفيت	ال ال	انقار	مطالبة يتوسكال ومواء	ئاتة محوار	今なんいいかれの	دقبابتيدح	نبرخره معدنا كالمحيث	وسألء بياشى	نام ما لکسکاشتکارمعداحوال	نام ما لک معداحوال	ないうかっ	نبركعان	برخيون
- 1	1	14			0,10		ブ ス		عبرالركان وترج مرزره كانتر بمر يداا فحرداران تبادله دهندگان عبرالدول وعلم نبی لهان ومها ته زیرمه بیروه کبیر گرایی ای وعلی دکه تبر دنبادگر هفتره و اعلم با تفان منظور ای مها ۵ ناهده زوج منظور ایر فان اا برارماتان	عجرا مضى و مورس الحرك ال اله مرا المر والمر فلهم فها الريك وليوب المه كإن فحه مرايد بيار اله كإن فحه مجانه بيكم دفر ال إلى وفيا في الكركور ومجاة وفيا في الكركور وجمده وكور		file and the second sec	
adi di	d was	CHE CHANGE OF THE COLUMN THE COLU	the state of	4	Sub D.	By said	19.		محمرل تمید و تی پوری و موری رمثیر و قرامضل و فردالا اکر و مشفیجه کو دالانکفت و عملم تی دالدکت کفت کو دالان بالیان المور مولدگونان داکه ماکنده	وفتراراته وخیراته رمولت اله کهان که مرابع بی و ومهای محبوبه دکرسٹر الدی درسے وعمال فی		0	

٣	1	۲	11	1+	9	٨	4	7	۵	ی مکھیت/ ہابت م	٣	٢	1
3	لہ ت	حوا انقال	اورواء		45		.6			•			
		1 8	مطالبة يترتكمال ومواء	موار	لكان جوزارمادا كرع	7.	فمرخر ومعنام كهيت	وماكراتياتى			زان	نزيجان	(-
e-,	~	٠٢.	بال	پرتدموار			·7;	2		نام ما لك معداحوال			
5)		•	-	-0	أكادا	1	人		علم في وقبيب الرّران	ومناالته وعبدالدسيد		1140	14
				1	أيارة	^ 4		-	البروغاني الدكر إن و البروغاني الدكر إن و	وعلم رسول وله	,	12	كوا
				-	V	7			المع دلالماره والمرعاة	كس لإن المناع في			
						7			فاطركه برابريكي و	وبرابراه والم			-
									مام ولدر راق بالوو	مینی ولداسیاس			
									رسول وهس ليان قبار	# - 12 0 16	,		
					+				یکی و جد وسن ومای	7 - 0			
	E.		151		-	del			يكو الحرامل				
	-	do			0	7			مینان کانش		5		-
	É	Kr.		-1	ىدى	Popular	To	-	على محرار محمال فورار	They're	F	יציון	
									مارتع قالمثن افریو زوجسر نژکن الگراهٔ او کی اگرزه				
		(4)							منون الدفراي المدها موه و ر				
	Ŀ				C	1			على ويرك ولد جمار فحرار			1140	
	é	内			ارجم	रीय	To		الع مليلي الته ولراسم الم				
				ı	1	NO.			عافط ماكرة كالبمازار مرقبل				
1		_		_	1-0	2 0		-	في الدروموالدستروك إن			IIAT	
the C	dww	-t to	kudy		ا كاء	1	KY		अधिरि हे मी मही			3	
h	tyre	veni	Clipt	Y	1	125			علىم الماسك وللسام				
4	P	well .	W	2	/	ELEIN	12		هرواران				
A	b		V.		EDY.	MA	Cy	1		1501:1			

۳	ır	11	1•	9	Ä	4	٦	۵	۲	۳	۲	1
تغمد	المانتالات المانة المرابع	مطالبة تشريكال دما	بالعرق الم	لكان جومزارعدادا كرتا ب	دقبالقيتم	نام خرومعه کھیت	وسائل آبياشی	نام كاشتكار معداحوال	نام ما لك معدا حوال	12/4	برکھان	نمرکیون
اربر مرادر مرادر	Libigaly Usy Tiar			10gr (sie.	瓜		وده ست	علىمان وغيرالرسترركان الؤر وُرُرُ رسامًا مُرُهِ كه بدا بر	4	幣	LT
	A company		-	きらし	129	附上公		رکاد	مري سرفاد دولتمناد	45		MAK
			•	(i)	2 4	X.		میرونه وی بیراک دیرونه وی بیراک دوکس ارامه وی			TAGL	
			(120	ng Cig	1		ماری مک ساری عام			1914	
					1211	60 P		میذان کانته	مينان كيوث	e e e		
,			no	12 20 PM	9,	or or	اراتا	زید کاروائ گز		المن المنافقة	لفئر	1-23
a. La	shed wirt !	& hui		No.	800	03						

			11	ضاه		ال الحقيدا ال	ر خسره گرداوری مضع مشکر	
	<u>()</u>	برم	0	<u> </u>	,	<u> </u>	بخسره گرداوری موضع مشکر	المنح
كمغيت	انقالات ا	C.	ر مزین	4	الحال الح	نام كاشتكار معداحوال	نام مالك معدا حوال	,
	/	OF W	روي	19	r	REVE	16/	Kg
	1	Can Sea	بالمؤي	u	V	معتبوه رکاری و قدیم مبلک مدکس ۱۰ کوروفیم ملوی مک	الي رفاد	PA.
,	1	SE TO	ÉU	10	M	الودعاش الم	عنم الدوممبالرسید کران الور مزرگر اکو مبرابرس ماکنانده ما چی برسور	914c 08.6 1195c 402/c
المجاد المتقال المجاد المراث في الم	مانزو مادر ومراه ومراه مراج	المحارق المحار	المادم برابر الاركم دركم	12/20/2011	1 1 6 2 2 6	جهان ولبرزای و کمن ولر جاری برابر که دلان چ	علمه کان وحمده آیان رزای کو مدالبرها کو سروری وحمده کیان چرار کو مرابریای و گار و کسن کران ومهای مالی فالنبری در در مرابرهای کویس مرابی سازانده	
مع اسلال معرده ولر رای بنا) معام فاحد رود و بر	ررائد دولایه دولایه	رسوا و الما الما الما الما الما الما الما	الماري مرادم الماري الماري الماري الماري الماري	ا كر كرا	ا ا	Executive Engineer (NAB) Construction Division Canderbal	معيده و تعول ان دهيان که مرابع لون ساکنا مذه اله ما المعلم المعطليده ما معمل المعطليده	PAT AND AND
Ø €	DM2	-0		150	who	D.T.O	A DE LA COMPANIE DE L	division division

1 , S .	0	(51)	Mary.
ضلع گاندین	رماً) مخصيل رار	اب خسره گرداوری موضع م	إنتخ
4 7 0 6		The state of the s	
رقبہ اللہ اللہ اللہ اللہ اللہ اللہ اللہ ال			
و المالية الما	نام كاشتكار معداحوال	نام مالك معدا حوال	.Z.
الم	ع کا تنال ومزیم کورزاد	ر الى وربول وريسم لهان والن لى بدا بريك الد والدوليسلم يكي	
Cura - 191 no 2/2 11 -		دسملطان وسمال دسترار وجبار دخادر دا در لوان نخفار یکی در ریکی ونشیر	
ه من الله المالية الما		كيمريما ۽ تحريف لفف توسطه والدو فذكر إن ومهام فئن دائر عالم كھ	
2 plante grant		بالبرافي در الله ولديم وقاله	
		روی خربرام کا کور وربران ورج	
		ای فالین و فرو مین کرماید که در مرکز و عمدالور پیزوعلیم و	y
		علىما في وعلىم نبي أران است د برابر يك شافي ساللاه	57
ا ای ای ای ای ای ای الات این این الات این الات ای	/	رهل وفنرو لوع مرفزه لا م	1 Ko
المادي ال	ک در ایران جما ری مرابر کی و گله وکس ومهای ماکی	e C	6
The said of all sing the	الترجيب ملك الحداران		
مرك المالي المالية الم			
Authoritected with to collect for -	مول ولير في الحروار ماريخ ما الديد الدير الماعلية	المان والإلام وره الله الله الله الله الله الله الله ال	1 Ko
the very who by resert depo	ل حافظ ماكري ما المنظم	Execut (R&B) Con	ive Engineer
A Comment of the Comm	note the land of the state of t	VI Calor	38
C. C	P-T-O C	Mary L. A.	

	ð.						(52)	
*	Ü	الأر	1/2	ضلع_		يفاكم مخصيل لار	اب خسره گرداوری موضع	إنتخ
4	K	1	۵	١	Y	AUGUS IN		
		6		~	رق		material Palace	
ا العام	انقالات مرث ونگان	<i>C</i> *	رزين	•	رايز	نام کاشتکار معداحوال	نام مالك معداحوال	£.
-	/	41.20) હા	j.	1	فورطاست	باسمین حان زوجه موان الدین ماکمنه کجاری قله سر ترکسر	PAY MAN
v	/	かりこ) ોહો	11	1	20 mg	سروت فنيط ولد فنيطاليّه كفيّ ماكرَ لعل بازار مسريّنگر	Thy in the
-	1		ای اول		1	m क्यां के विश्व	منفی قرابون دار علیم دار ا منطو داریرضناکل سرنگر	7/4
۰	1	The s	161	/	1	र एक हिन्दे	غلىم الدولى قريال هوفي) ماكة كوُ مَرُ كا مؤرس	Ty M.
_	/	なら	انحاول	٦	r	عبدالرسي وعلمع الدلران حود م	الورولد كفارز رساكنه	Yg.
روزاردهی آما کمشر کرتینو محاور ۱۹ مردا) محاور داشه معرف اور داشه معرف و اور داشه معرف و اور داشه معرف و اور داشه	ام الله ام المام ام مری ام مری ام الحوا ام الحوا ام الحوا الموا	المراد المراد	(ک) موجه دخرد تعلی دخرد مسنو اوروز	الرام المرام الم	معم مورخ خابض مارت	ر کمف ولیروهان دوم کاروه اکھا پھیت رزادی و جمال کرلان مسلام کرائ ماکما نگردو کو میراند	2 16,16	FIGL A YES
	300	8/20	2000	18 8 18 8 8 8 8 8 8 8 8 8 8 8 8 8 8 8 8	sûr,	م مرد مزید کاروای گلا	Con Charles aluncided to the state of the st	September 1
1						(R&B) Construction Diversity Ganderbal	Bus Like Child	39

Annexure III

CENSUS AND SOCIO-ECONOMIC QUESTIONNAIRE

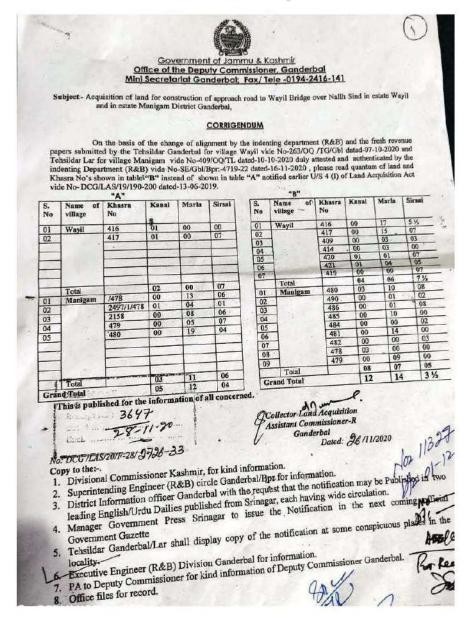
1. Questionnaire No:									
2. Name of the Sub-project Component /S	ite:								
3. Name of the Village:									
4. Name of the Tehsil:		3							
5. Name of the Zilla/District:									
6. Name of the State:									
7. Property/Survey No		91							
8. Land Type:									
9. Current use of Land									
10. Current Tenancy/Occupancy		,							
11. Name of the Land Owner		-							
12. Father's Name									
13. Age									
14. Religion									
15. Social Category									
16. Education									
17. Occupation									
18. Number of family members. Total	Male	Female							

19.	ls it woman head	led household?
	i. Yes	ii. No
20.	ls it a household	owned by physically handicapped?
	i. Yes	ii. No.
21.	Total Monthly inc	come of the family (in Rupees)
22. /	Area of the affect	ted land (in Square Feet)
23.	Type of structure	on land
	i. Temp	orary ii. Semi-Permanent iii. Permanent
24. /	Age of the struct	ure (Years)
25.	Type of Construc	etion Structure
31	Particulars	Type of Construction
lo.		(1). Simple (thatch/sack/bamboo/slats, (2) Earth/clay/sand
		(3) Wood, (4) Brick, (5), RCC (Concrete) (6) Corrugated
ļ	Roof	
:	Floor	
	Wall	
26.	Type of Impact (I	and Acquisition)
	i. Yes ii	. No
27. 1	Market Value of t	he land (in Rupees)

28. Agree	ed on:	
(i)	Volunt	ary Donation
(ii)	Direct	Purchase
(iii)	Acquis	ition through Private Negotiations under the State LA Act 1990.
(Decla	ration b	by the land owner)
29. Comp	ensatio	on Option
	(i)	Alternate Land (Land for Land
	(ii)	Option) Cash for Land
30. Desire	e Assis	tance and other help
1. 9	Shifting	Allowance
2. E	Employ	ment Opportunity in Construction work
3. 0	Others	(specify)
31. Is the	re alter	nate land available for exchange?
	i. Y	es ii. No. iii. Not Applicable
32. If Yes	, How f	far and the name of the place

Annexure IV

Notification for Land Acquisition



Annexure V

Socioeconomic details of Project Affected Families (PAFs)

S. No.	Name of PAPs	S/o, D/o, W/o	Age	Religion	Social Category	Education	Occupation	Family size	Monthly income	Vulnerability status	LA agreed category
1.	Mohammad Yousuf Rather	S/o Abdul Sattar Rather	52	Islam	General	10+2	Agriculture	5	10000	None	Acquisition through Private Negotiation
2.	Bashir Ahmad Rather	S/o Abdul Sattar Rather	50	Islam	General	Graduate	Service	3	30000	None	-do-
3.	Abdul Majeed Lone	S/a Ghulam Hassan Lone	53	Islam	General	Graduate	Business	5	40000	None	-do-
4.	Mohammad Shafi Lone	S/o Ghulam Hassan Lone	49	Islam	General	10+2	Agriculture	5	20000	None	-do-
5.	Mushtaq Ahmad Lone	S/o Ghulam Hassan Lone	48	Islam	General	P.G	Service	4	45000	None	-do-
6.	Zahoor Ahmad Khan	S/o Ali Mohammad Khan	44	Islam	General	P.G	Service	5	50000	None	-do-
7.	Abdul Rashid Bhat	S/o Abdul Wahab Bhat	54	Islam	General	P.G	Business	5	50000	None	-do-
8.	Abdul Rashid Zargar	S/o Mohd. Anwar Zargar	52	Islam	General	Graduate	Business	3	60000	None	-do-
9.	Ghulam Ahmad Zargar	S/o Mohd. Anwar Zargar	55	Islam	General	10 th	Business	3	30000	None	-do-
10.	Noor Mohammad Zargar	S/o Mohd. Anwar Zargar	57	Islam	General	10+2	Agriculture	4	20000	None	-do-
11.	Gulshan Akhter*	W/o Showkat Ahmad Ganai	38	Islam	General	Graduate	Service	6	35000	None	-do-
12.	Mohammad Sidiq	S/o Ab. Razaq Ganai	54	Islam	General	P.G	Business	5	30000	None	-do-

Annexure VI

Summary of Resettlement Impacts

S. No.	Name of legal title holder	Survey No.	Area	Land ownership status	Area in m²	Nature of impact
Vayil si	de (Srinagar side)/Left Approach	16				1
1.	Mohammad Yousuf Rather S/o Abdul Sattar Rather	409 Min	1.5 Malra & 1.5 Sirsai	Private	42.075	Permanent land acquisition
2.	Bashir Ahmad Rather S/o Abdul Sattar Rather	409 Min	1.5 Malra & 1.5 Sirsai	Private	42.075	Permanent land acquisition
3.	Abdul Majeed Lone S/o Ghulam Hassan Lone	414	01 Malra	Private	25.25	Permanent land acquisition
4.	Mohammad Shafi Lone S/o Ghulam Hassan Lone	414	01 Malra	Private	25.25	Permanent land acquisition
5.	Mushtaq Ahmad Lone S/o Ghulam Hassan Lone	414	01 Malra	Private	25.25	Permanent land acquisition
6.	Zahoor Ahmad Khan S/o Ali Mohammad Khan	416 & 417	01 Kanal 10 Malra & 6.5 Sirsai	Private	775.70	Permanent land acquisition
7.	Abdul Rashid Bhat S/o Abdul Wahab Bhat	417	02 Malra & 06 Sirsai	Private	67.30	Permanent land acquisition
Maniga	 am side (Lar side) / Right Approach					
8.	Abdul Rashid Zargar S/o Mohd, Anwar Zargar	480 Min & 490 Min	15 Malra & 01 Sirsai	Private	381.55	Permanent land acquisition
9.	Ghulam Ahmad Zargar S/o Mohd. Anwar Zargar	480 Min & 490 Min	15 Malra & 01 Sirsai	Private	381.55	Permanent land acquisition

Jhelum Tawi Flood Recovery Project (JTFRP)

13.	Sami-ul-lah	S/o Gh Rasool Hafiz	38	Islam	General	P.G	Service	4	40000	None	-do-
14.	Suna ullah	S/o Gh Ahmad Ganai	47	Islam	General	10+2	Business	4	60000	None	-do-
15.	Habibullah Ganai	S/o Mohd. Subhan Ganai	62	Islam	General	10 th	Agriculture	5	15000	None	-do-
16.	Nisar Ahmad Lone	S/o Gh Moh-ud- Din Lone	48	Islam	General	10 th	Business	5	10000	None	-do-
17.	Owner not known#										

Note: * The land is in the name of female partner. However, the family is headed by a male and as such doesn't fall under vulnerable category of female headed household.

One owner of land parcel was not identified during census/land survey as the person reportedly belongs to some other district.

Annexure VII



The Jammu and Kashmir Land Acquisition Act, 1934

Act 10 of 1934

Keyword(s): Land, Person Interested, Court, Collector, Revenue Minister, Entitled To Act

DISCLAIMER: This document is being furnished to you for your information by PRS Legislative Research (PRS). The contents of this document have been obtained from sources PRS believes to be reliable. These contents have not been independently verified, and PRS makes no representation or warranty as to the accuracy, completeness or correctness. In some cases the Principal Act and/or Amendment Act may not be available. Principal Acts may or may not include subsequent amendments. For authoritative text, please contact the relevant state department concerned or refer to the latest government publication or the gazette notification. Any person using this material should take their own professional and legal advice before acting on any information contained in this document. PRS or any persons connected with it do not accept any liability arising from the use of this document. PRS or any persons connected with it shall not be in any way responsible for any loss, damage, or distress to any person on account of any action taken or not taken on the basis of this document.

LAND ACQUISITION ACT, 1990 (1934 A.D.)

THE STATE LAND ACQUISITION ACT, 1990 (1934 A.D.)

ACT, NO. X OF 1990

CONTENNTS

Section.

PART I

PRELIMINARY

- Short title, extent and commencement.
- Validation of the former acquisitions of land.
- 3. Definitions.

PART II

ACQUISITION

Preliminary investigation.

- Publication of preliminary notification and powers of officers thereupon.
- 5. Payment for damage.
- 5-A. Hearing of objections.

Declaration of intended acquisition.

- Declaration that land is required for public purpose.
- After declaration Collector to take order for acquisition.
- Land to be marked out, measured and planned.
- Notice to persons interested.

Section.

- 9-A. Notice to be served on head of department for which land is to be acquired.
 - Power to require and enforce the making of statements as to names and interests.

(Enquiry into measurements, value and claims, and award by the Collector.)

- 11. Enquiry and award by Collector.
- Correction of clerical or arithmetical errors etc.
 - Award of Collector when to be final.
 - 13. Adjournment of enquiry.
 - 14. Power to summon and enforce-attendance of witnesses and production of documents.
 - Matters to be considered and neglected.

Taking possession.

- 16. Power to take possession.
- Special powers in case of urgency.
- Payment of compensation before acquisition proceedings are completed.

14

LAND ACQUISITION ACT, 1990 (1934 A.D.)

Section.

Section.

17-B. Determination of compensation and recovery of excess amount.

PART III

REFERENCE TO COURT AND PROCEDURE THEREON

- 18. Reference to Court.
- 19. Collector's statement to the Court.
- 20. Service of notice.
- Restriction on scope of proceedings.
- 22. Proceedings to be in open Court.
- Matters to be considered in determining compensation.
- 24. Matters to be neglected in determining compensation.
- 25. Rules as to amount of compensation.
- 26. Award.
- 27. Costs.
- 28. Interest.
- 29. Market value not to form part of the amount of compensation.

PART IV APPORTIONMENT OF COMPENSATION

- Particulars of apportionment to be specified.
- Dispute as to apportionment.

PART V

PAYMENT

- Payment of compensation or deposit of same in Court.
- 33. Investment of money deposited in respect of lands belonging to persons incompetent to alienate.
- 34. Investment of money deposited in other cases.
- . 35. Payment of interest.

PART VI

TEMPORARY OCCUPATION OF LAND

- 36. Temporary occupation of waste or arable land Procedure when difference as to compensation exists.
- 37. Power to enter and take possession, and compensation on restoration.
- 38. Difference as to condition of land.

PART VII

ACQUISITION OF LAND FOR COMPANIES

 Procedure with regard to acquisition of land for Companies.

LAND ACQUISITION ACT, 1990 (1934 A.D.)

Section.

- Procedure with regard to Government sanction.
- Agreement with the Government.
- 42. Publication of agreement.
- 42-A. Acquisition of land for a corporation or a local authority etc.

PART VIII

MISCELLANEOUS

- 43. Service of notice.
- 44. Penalty for obstructing acquisition of land.
- 45. Magistrate to enforce surrender.
- Completion of acquisition not compulsory, but compensation to be awarded when not completed.

Section.

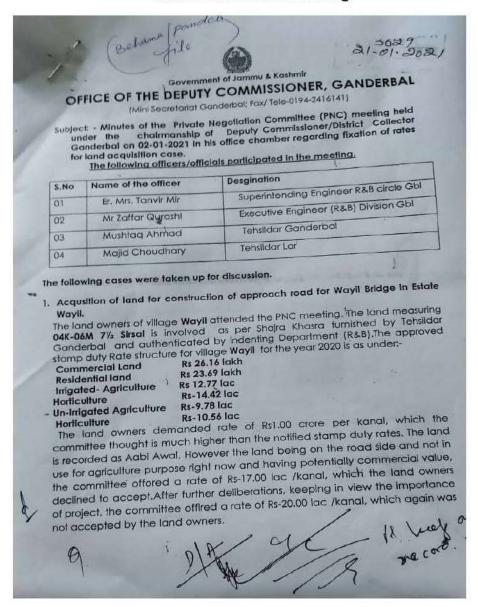
- Acquisition of part of house or building.
- Acquisition of land at cost of a local body, person or body of persons.
- 49. Exemption from stamp duty and fees.
- 49-A. Acceptance of certified copy as evidence.
 - Notice in case of suits for anything done in pursuance of this Act.
 - Procedure with respect to actions under this Act.
 - 52. Appeals.
- 52-A. Delegation.
 - 53. Power to make rule.

Amendments made (after 1972 edition) by Act No .-

- 1. VII of 1972.
- XX of 1988.

Annexure VIII A

Minutes of the First PNC Meeting



Since the project has been taken up under JTFRP and the compulsory mode of accusition has been prohibited, the committee decided to take up the matter with the Divisional Commissioner Kashmir for approval of rates as per the notified stamp duty rates for commercial land, so that the execution of work on this prestigious project is not hampered.

Acquisition of land for construction of approach road to Wayii Bridge in Estate Manigam.

The land owners of village Manigam attended the PNC meeting. The land measuring 08K-07M 05 Sirsal is involved as per Shajra Khasra furnished by Tehsildar concerned and authenticated by indenting Department (R&B). The approved stamp duty Rate structure for village Manigam for the year 2020 is as under:-

Commercial Land
Residential land
Irrigated- Agriculture
Horticulture
Un-Irrigated Agriculture
Horticulture
Horticulture
Rs-15.05 lac
Rs-15.28 lac

The land owners demanded a rate of Rs 35.00 lac per kanal, which the committee thought is much higher than the notified stamp duty rates. The land is recorded as Aabi Awal / Aba Wari. After long deliberations and persuasions, a uniform rate of Rs 23.10 Lac (Rupees towenty three lac and ten Thousand) per Kanai was offered which the land owners and indenting Department accepted and same was fixed in the instant case.

The meeting ended with vote of thanks to and from the chair.

S/d
District Collector
(Deputy Commissioner)
Ganderbal
Dated: 21 - 21 - 2021

No: DCG/LAS/21/9969-68 Copy to the:-

1. Divisional Commissioner Kashmir for kind information.

2. Superintending Engineer (R&B) Circle Ganderbal for information.

3. Executive Engineer (R&B) Division Ganderbal for information

4. Tehsildar Ganderbal for information.


5. Tehsildar Lar for information.

6. Office record file

Collector Land Acquisition
Assistant Commissioner-Revenue
Ganderbal

Annexure VIIIB

Minutes of the Second PNC Meeting



Annexure IX

Government of Jammu and Kashmir OFFICE OF THE DEPUTY COMMISSIONER GANDERBAL. (Mini Secretariat Complex Duderhama).

Phones: 0194-2416142/ 0194-2416388/ Fax: 0194-2416141
Web Address: http://ganderbal.nic.in Email: Ganderbal@nic.in

NOTIFICATION NO: /42 -DCG OF 2020 DATED: 01-01-2020

In pursuance of SRO 303, Sub-Rule 2(C) of Rule 04 of Jammu & Kashmir, Preparation and Revision of Market Value Guideline Rules 2011, issued by the Finance Department, Government of Jammu & Kashmir, the Market Value Guidelines of Urban Plots, Urban built-up Properties and Agricultural Land in District Ganderbal, are hereby notified as per Annexures- Form-I (Market Value Guidelines of Urban Plots), Form-II (Market Value Guidelines of Urban built-up Properties) and Form-III (Market Value Guidelines of Residential/Commercial/Agricultural/Horticultural Land) in line with the approval accorded by the Divisional Valuation Board Kashmir vide their No. DivCom/LAS-RoL/649-III/6918 dated 31-12-2019 and subsequent corrigendum issued vide No.DivCom/LAS-ROL/649-III/6920dated:01/01/2020.

The Market Value Guidelines so notified shall be valid w.e.f. 01-01-2020 to 31-12-2020 as per SRO-221 dated 18-05-2018 of Finance Department Government of J&K.

District Collector (Deputy Commissioner), Ganderbal.

No. DCG/SQ/2020//704-17/8, Dated: 9/-01-2020

Copy for information to the:

- 1. Ld. Advocate General, J&K, Jammu.
- 2. Financial Commissioner, Revenue, J&K, Jammu.
- 3. Divisional Commissioner, Kashmir, Srinagar.
- 4. Chief Conservator Forests, J&K, Jammu.
- 5. Commissioner of Stamps, J&K, Jammu.
- 6. Director Agriculture, Kashmir.
- District Registrar Ganderbal with the request to circulate a copy of the notified rates among all Sub-Registrars within his jurisdiction.
- 8. Additional Inspector General of Stamps, Kashmir Srinagar.
- 9. Deputy Commissioner, Stamps, Kashmir, Srinagar.
- 10. Regional Director Survey and Land Records, Srinagar.
- 11. General Manager, Government Press Srinagar with the request to Publish the above notification along with its Annexures in next issue of Government Gazette.
- 12. District Informatics Officer, NIC, Ganderbal. He is requested to upload the notification along with the Annexures on the official website of the office.
- 13. Sub-Divisional Magistrate Kangan.
- 14. Tehsildar Ganderbal/Kangan/Lar/Wakura/Tulamulla/Gund.

Draft letter 2019

a

<u>FORM-I</u> Market Value Guidelines of Urban Plots for Calendar year 2020

S.No.	Name of City/Municipal	Ward No.	Name of	Value of Plot per k	anal (in Lacs)
	Committee		Village	Commercial	Residential
1	Srinagar	74	Pandach	51.31	36.75
2.	Municipal Corporation	75	Dadinowbugh	19.24	13.11
3	Ganderbal	3	Ganderbal	54.05	25.13
4	Municipal Committee	1,2	Beehama	54.05	33.88
5	OSMINICO	9,10,11,12	Saloora Partly	33.60	25.31
6		13	Bamloora partly	33.60	25.31
7		8	Gangerhama	32.63	25.31
8		5,6	Duderhama	53.53	33.41
9		7	Fatehpora	27.81	24.32

District Collector
(Deputy Commissioner Ganderbal)

FORM-II

Market Value Guide Lines of Urban Built Up Properties for the year 2020

S.	Ward	Name	No.of		Posid	ential	Valu	e of bui	lt up pro	perty p	er Sq. Fe	et (in ru	pees)							
No.		of village	Storeys		Kesig	ential			Sho				Offic	ces			Godo	wns		Rer
1		_		Α	В	С	D	Α	В	С	D									
		ba	Single	2427	2145	1846	1619	2203	1944	1674	1468	A	В	С	D	Α	В	С	D	
		de de	Double	3747	3217	2798	2373	0	0	0	0	2427 3747	2145	1846	1619	1000	1673	1440	1263	
		Ganderbal	Third	5173	4418	3796	3337	0	0	0	0	5173	3217	2798	2373	0	0	0	0	1
2	_	0	Fourth	6303	5496	4649	4251	0	0	0	0	6303	4418	3796	3337	0	0	0	0	1
2		£	Single	2427	2145	1846	1619	2203	1944	1674	1468	2427	5496	4649	4251	0	0	0	0	1
		gac	Double	3747	3217	2798	2373	0	0	0	0	3747	2145	1846	1619	1893	1673	1440	1263	
		Pandach	Third	5173	4418	3796	3337	0	0	0	0		3217	2798	2373	0	0	0	0	
		4	Fourth	6303	5496	4649	4251	0	0	0	0	5173	4418	3796	3337	0	0	0	0	1
3		2	Single	2427	2145	1846	1619	2203	1944	1674	1468	6303	5496	4649	4251	0	0	0	0	1
		Beehama	Double	3747	3217	2798	2373	0	0	0	0	2427	2145	1846	1619	1893	1673	1440	1263	
- 1		seh	Third	5173	4418	3796	3337	0	0	0	0	3747	3217	2798	2373	0	0	0	0	
		m m	Fourth	6303	5496	4649	4251	0	0	0	0	5173 6303	4418	3796	3337	0	0	0	0	1
4			Single	2427	2145	1846	1619	2203	1944	1674	1468	2427	5496	4649	4251	0	0	0	0	
		× 2	Double	3747	3217	2798	2373	0	0	0	0	3747	2145	1846	1619	1893	1673	1440	1263	4
		Saloora Partiy	Third	5173	4418	3796	3337	0	0	0	0	5173	3217	2798	2373	0	0	0	0	
		S S	Fourth	6303	5496	4649	4251	0	0	0	0	6303	4418	3796	3337	0	0	0	0	
5		>	Single	2427	2145	1846	1619	2203	1944	1674	1468	2427	5496	4649	4251	0	0	0	0	
		5 -	Double	3747	3217	2798	2373	0	0	0	0	3747	2145	1846	1619	1893	1673	1440	1263	_
		Dadinow -bugh	Third	5173	4418	3796	3337	0	0	0	0		3217	2798	2373	0	0	0	0	
		유	Fourth	6303	5496	4649	4251	0	0	0	0	5173	4418	3796	3337	0	0	0	0	
6			Single	2427	2145	1846	1619	2203	1944	1674	100	6303	5496	4649	4251	0	0	0	0	
**		l E	Double	3747	3217	2798	2373	0	0		1468	2427	2145	1846	1619		1673	1440	1263	3
		은 글	Third	5173	4418	3796	3337	0	-	0	0	3747	3217	2798	2373	-	0	0	0	
		Bamloora Partiy	Fourth	6303	5496	4649	4251	0	0	0	0	5173 6303	4418 5496	3796 4649	3337	-	0	0	0	
				1305	750		1231	_ "	0	U	0	0303	5496	4649	4251	0	0	0	0	

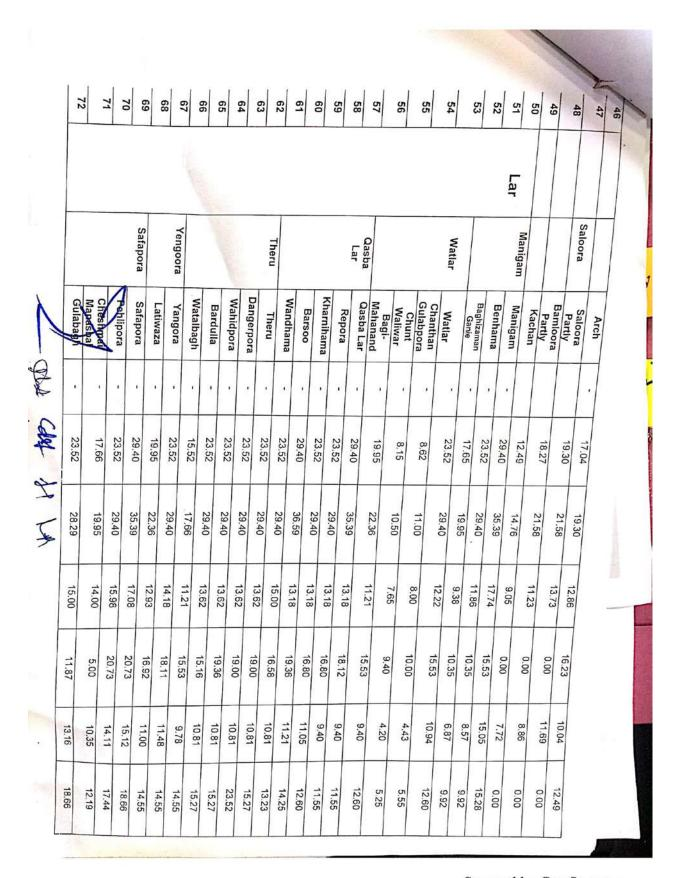


	*	7		2	X		
_	9.51	19.30	17.03	а	Baderkund		
_	9.51	19.30	17.03		Mallapora		Ganderbal
5	12.85	19.30	17.03	-	Shampora	Ganderbal	
35	17.85	21.00	18.90	c	Gundørehman		
12.60	12	17.85	16.80	1	Harran	Harran	
10.50	10	13.65	11.55		Gundmomin		
11.55	_	16.80	14.70	r	Kastoripora		
10.50	10	16.80	14.70	,	Hakimgund		
13.65	<u></u>	18.90	16.80	,	Hatbara	Hatbura	
13.65	7	18.9	16.8		Shallabugh	onalbugn	
9.45	"	11.55	10.50		Kokagund	2	
9.45	9	11.55	10.50		Dumarg		Tulamulla
9.45	9	11.55	10.50		Devipora		
9.45	"0	11.55	10.5		Gund	Gund Roshan	
9.40	9.	10.50	9.45		Rahitar	Rabitar	
92	8.92	17.64	14.70	,	Chundina		
11.25	1	16.25	14.70		Senpora	0010010	
11.55	11.	21.00	18.40		- unaniuna	Sehnora	
Agricultural	Agric	Commercial	residellidi		Tullamalla	Tulmulla	
Irrigated			Posidontial	Etc			
Value per kanal (Rs in lacs)	Valu			taraf/	(Halqa	

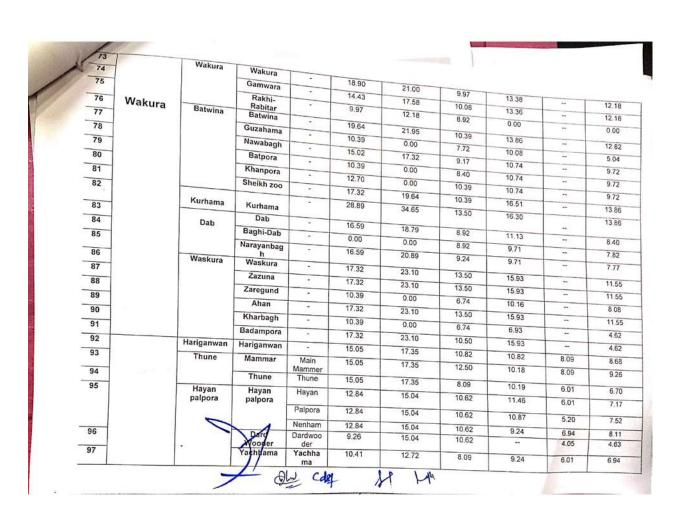
(Form-III) MARKET VALUE GUIDELINES OF AGRICULTURAL LAND FOR THE YEAR 2020

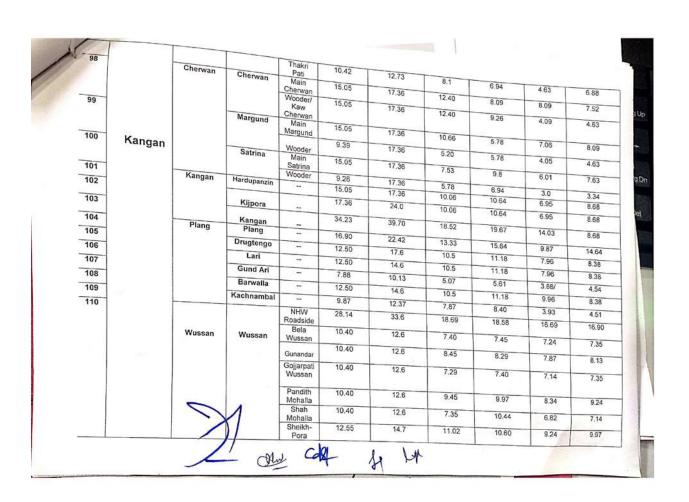
	45	44	43	42	41	40	39	38	37	36	35	34	33	32	<u>u</u>	30	23	200	3 !	27	26	25	24	23	22	21	20
		u !			Nuner	-			Wailoo									Khalmulla				Dadeillalla	Didorham			Decilalia	Rechama
X	Choudan bagh Babos pora	Mirdabagh	0	Saderbagh	Nunner	Urpash	Chappergun	Gutlibagh	Wailoo	Wailoo Balla	Bakoora	Wanihama Balla	Hadoora	Shahama	Warpahoo	Busserbugh	Babadaryad in	_		Gadoora	Rakhi-Kujjar	-		Ranil	Darend	Walshanibagh	Malababit
2									3	1	1			·			·		•			,			,		
The state of the s	. 17.04	23.79	17.04	14.76	23.79	12,49	14.76	12.49	23.69	19.30	22.71	12.49	14.76	24.98	24.98	24.98	12.49	24.98	12.49	22.71	0.00	22.71	45.42	39.74	22.71	28.39	(B)200(C)
P T	19.30	29.72	19.30	17.04	29.72	14.76	17.04	14.76	26.16	21.58	24.98	14.76	17.04	28.39	28.39	28.39	14.76	28.39	14.76	24.98	0.00	24.98	47.69	43.16	34.06	39.74	
*	12.11	17.20	9.07	8.65	18.08	9.52	8.05	8.05	12.77	10.81	19.03	8,65	9.52	19.03	19.03	19.03	8.05	21.63	11.25	18.02	0.00	12.86	44.14	35.43	12.86	15.07	
	17.73	18.64	11.23	10.44	20.14	10.78	9.08	9.08	14.42	12.26	13.05	11.25	11.25	21.23	21.23	21.23	9.99	21.22	12.49	0.00	0.00	0.00	0.00	18.74	0.00	13.62	8.88
	8.58	12.67	5.90	5.90	12.67	7.32	5,90	5.90	9.78	7.90	11.59	5.90	6.81	13.00	13.00	13.00	5.90	13.85	9.42	16.46	3.74	11.35	17.04	18.17	11.35	13.25	1.11
	10.56	15.66	8.28	8.51	14.42	7.95	6.69	7.47	10.56	8.86	12.60	8.51	8.51	16.13	16.13	16.13	6.82	16.46	10.78	0.00	0.00	0.00	0.00	18.62	0.00	13.62	0.00

Scanned by CamScanner



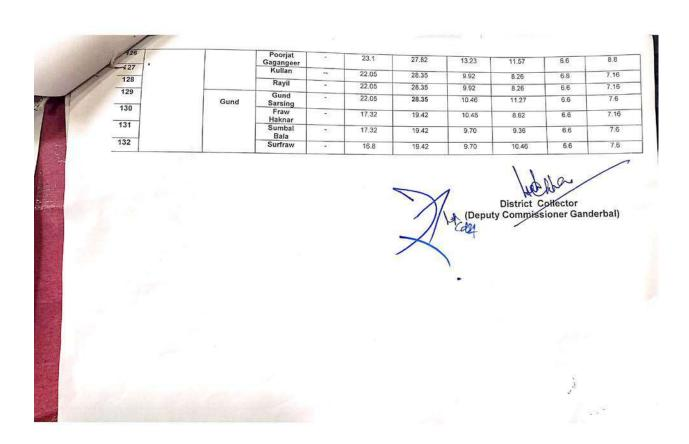
Scanned by CamScanner





111			Dar Mohalla	14.64	16.8	10.97	10.60	9,55	10.39
		Chinnar	NHW Roadside	28.24	33.6	15.69	15.33	10.5	12.70
			Bomie Mohalla	14.7	16.8	11.13	11.02	10.08	11.02
			Rather Mohalla	14.7	16.8	12.28	13.12	10.18	11.02
112	Akhal		Main Chinner	14.7	16.8	12.18	13.12	10.18	8.08
	Aknai	Akhai	Check Akhal	12.72	15.07	11.10	12.40	6.94	7.54
			Kunmulla	12.72	15.07	9.83	9.80	6.94	7.43
			Gounchi Mohalla	12.72	15.07	4.86	4.04	4.12	4.12
			Batpora Akhal	12.72	15.07	10.76	11.02	9.26	9.80
113		Tangchatter	Main Road Tangchater	15.07	17.35	12.40	11.57	8.08	7.33
			Tangchater	12.72	15.07	9.26	9.8	6.01	6.69
114		Nila Najwan	Nilla Najwan	8.09	10.41	4.86	4.28	4.04	4.12
		,	Nilla Road side	8.09	10.41	5.78	5.78	4.12	4.86
115	Chattergul	Chattergul	Gujarat Chattergu	8.19	10.39	5.05	4.62	3.62	4.09
	0	1	Pethpora Chattergu	7.92	10.13	6.14	6.24	5.19	5.35
)/	Main Chattergul	14.7	16.8	10.5	10.13	6.93	8.08

1	1-									
116				Mangam Chattergul	14.49	16.74	10.34	10.23	6.93	8.0
		4	Aari		12.55					
		1	Goripora	Main Ari	12.55	14.53	9.40	7.51	7.35	7.1
				Guripora	12.43	14.53	9.40	7.51	7.35	8.0
				Ari Pethpora	7.93	6.99	5.04	4.21	5.1	4.8
117				Detpora Goripora	7.93	10.13	9.40	7.51	7.35	7.1
V0309		Wangath	Wangath	Main Wangath	9.97	12.17	7.77	7.73	5.57	5.5
				Baba nagri	9.97	12.17	7.77	7.77	4.4	4.7
118			Khanan	Wani aarm	9.97	12.17	7.56	7.77	4.4	4.7
119			Knanan	Main Khanan	9.97	12.17	7.87	8.87	5.88	7.4
			Barnebugh	Main Barnebugh Poshkar	9.97	12.17	7.87	8.87	5.88	6.6
120			Damili			12.17	7.87	8.87	5.88	6.0
121			Bamlina	Main Bamlina	10.5	12.59	7.87	8.87	5.78	5.7
		Haripora	Haripora	NHW Roadside	28.11	33.28	17.57	15.16	10.5	10.3
				Haripora Mohalla Bonizella	16.78	22.54	12.59	11.54	9.23	10.0
122				Mohalla Dar	10.5	12.59	5.25	4.83	4.47	4.7
			Arhama	Mohalla Khan	10.18	12.59	6.30	6.04	5.25	5.3
123				Mohalla Anderwan	5.88	8.29	7.45	7.24	6.30	6.7
			Andervan	Bangward Anderwan	8.19	10.39	2.95 6.93	3.05 6.19	3.89	2.7
124			Nilgramt	Zaban	16.8	22.05		15/19/2	3.79	3.9
125	Gund	Sonamarg	Sonamarg	-	39.9	56.07	14.87	-	8.82 17.08	



Annexure X


LIST OF CONSULTED PARTICIPANTS AND THEIR SIGNATURES DURING CONSULTATION

Dat 5.No		12:00 par Consu	Age/Se	ducted By: AW	in L. gr
1	Participant Non Kaf Ali	land. In	×		1
2	Saba Astraj		111	gardened.	Part 120/01/2010
3	The second secon	Super pol	31/F	JE, Para	full solsis
E E	Modern on.	getting	29/0	1 Paris	dullet
	digigue gras	Saluis	26/m	heymon	Out .
	sharing inde	peay to	49/M	Restant	Diff
	Phone Kent	" wayit,	yelm	Sarpand	aal
	Prosy 4h	wayie,	Salan	9419000	82
	Manir Au	may it,	40/m	14	The will
	szenor or	mansiz,	1	· frsi~en	- Cano
	Se. noce	Sadines	20/M	frn ~en	JA63
	No Mar	way it	37/11	& Below	c colly
-	ayer Elm	water	30/2	2 Finger	- The
	Earler fight	wayte	MA	Stoffeet	- (4 bosses
	Espen Hances	NEGHT!	32/11	39 over	()
	fames An	Suppose	48/1	feeter-	30
1.	6. Mold Mis	Gardesters.	64/M	Rp. Rolling	4. Oslus
1	Yearis ferris	backerby	anla	1 /	علم صر
+	- 3	gue proto	ge m	granian	full.
1	age occord	gaduro.	18/8	phs	Draw
	Stelen Makes	Sidney	18/8	shout	Simple:
		was photology	نها	we vish	
	1 Countre	W Hoteligum	MIL	We Har	

JHELUM TAWI FLOOD RECOVERY PROJECT (JTFRP) LIST OF THE PARTICIPANTS IN PUBLIC CONSULTATION WITH SIGNATURES Name of the Sub-project: Destige to Court of 2 Case menice Location of the Meeting/Consultation: Allfed Curan Date: 20 15 200 Time: 1.10 PM Consultation Conducted By: Aulin Name of the Address Age/Se Occu pation Signatures Participant ensen n/n Was Alw Tentry over 2 Partner Wh erneus. 3 worker Mem Ind 40/19 J 06 9 10 252/2 11 1000 26/11 12 13 14 30/m 15 16 17 ALLED STONE CRUSHER Manigam, Wayil, Ganderbal 18 Any rackey. — 9/49450166 At yours Touting - 7889494377; Ac conducted a course very (Arched Stone) 91494 50166

Annexure XI
CONSULTATION PHOTOGRAPHS OF WAYIL BRIDGE







Meeting with the Chief Engineer (Er. Sami Arif) of PWD (R&B) dated: 19/06/2020



During meeting with the Superintendent Engineer (SE) PWD R&B Dated: 20/06/2020

Annexure XII

Public Consultations held from 19.11.2022 to 23.11.2022







Consultation Sheets



Jhelum Tawi Flood Recovery Project-World Bank Funded

, -1	oject Name: Wayil Bridge - Grandersal
nsu	Itation conducted by: Winner Sop"
	Time: 19 - Nov 2021 330 /m.
	(D)
	Name of PAF Mohd yourny. Yo Satar Rather & Bashur Address of PAF ways wayse
	Name of PAF Mohal yourself . 90 salar work sp salar
	Khasra number of Land Acquired 409
A	Do you know that O3MMR 035ccM(quantity) of Land from Khasra Number. 407 is being acquired by R&B Kashmir for the Construction of the Wayil Bridge over Nallah Sindh under Jhelum Tawi Flood Recovery Project?
	Yes/No
121	
	What was the usage of the land being acquired by DSB Keebmin for construction of
:01	What was the usage of the land being acquired by R&B Kashmir for construction of Wavil bridge?
:01	Wayii bridge?
:01	Wayil bridge?
, Cl	Wayii bridge?
D	Wayil bridge?
D	Wayil bridge?
	Wayil bridge? Response: Self Cultivation—Carlier— What crops you cultivate over this patch of land if any?
	Wayil bridge? Response: Suf Cultivation—Carlier— What crops you cultivate over this patch of land if any? Paddy
	Wayil bridge? Response: Self Cultivation—Carlier— What crops you cultivate over this patch of land if any? Paddy B Maize
	What crops you cultivate over this patch of land if any? Paddy B Maize C Wheat
	What crops you cultivate over this patch of land if any? Readdy B Maize C Wheat D Others
	What crops you cultivate over this patch of land if any? Paddy B Maize C Wheat
С	What crops you cultivate over this patch of land if any? Readdy B Maize C Wheat D Others
С	What crops you cultivate over this patch of land if any? What crops you cultivate over this patch of land if any? A Paddy B Maize C Wheat D Others — Paddy cultivatly button—
С	What crops you cultivate over this patch of land if any? What crops you cultivate over this patch of land if any? Paddy B Maize C Wheat D Others — Paddy cultivaty button— What type of structure was constructed on this patch of land if any? A House B Shop
C	What crops you cultivate over this patch of land if any? What crops you cultivate over this patch of land if any? Paddy B. Maize C. Wheat D. Others — Paddy cultivate your fully button— What type of structure was constructed on this patch of land if any? A. House B. Shop C. Building
C	What crops you cultivate over this patch of land if any? What crops you cultivate over this patch of land if any? Paddy B Maize C Wheat D Others — Paddy cultivaty button— What type of structure was constructed on this patch of land if any? A House B Shop
C	What crops you cultivate over this patch of land if any? What crops you cultivate over this patch of land if any? Paddy B. Maize C. Wheat D. Others — Paddy cultivate your fully button— What type of structure was constructed on this patch of land if any? A. House B. Shop C. Building
С	What crops you cultivate over this patch of land if any? What crops you cultivate over this patch of land if any? Paddy B. Maize C. Wheat D. Others — Paddy cultivate your fully button— What type of structure was constructed on this patch of land if any? A. House B. Shop C. Building
С	What crops you cultivate over this patch of land if any? What crops you cultivate over this patch of land if any? Paddy B. Maize C. Wheat D. Others — Paddy cultivate your fully button— What type of structure was constructed on this patch of land if any? A. House B. Shop C. Building



& TAVVI VERY PROJECT	Jhelum Tawi Flood Recovery Project-World Bank Funded
F.	Do you know about Private Negotiation Committee (PNC)Meetings held before finalizing the compensation of your land?
G	Were you or your representative participated in the PNC-meetings?
	YES/NO
Н	Were you agreed with the decisions in the PNC?
	Is there any loss of Livelihood due to this Land Acquisition?
Rem	lecision of Proc and South
Pr	ve pecision Sheet Meeting sheld on 05/07/202
Sign	entered Houself Broker Almer. The Number:
Phor	ne Number: 1 1006404829
	tel Mund

INELUM DO RECOV	Jhelum Tawi Flood Recovery Project-World Bank Funded
	Warie Brilas
	Sub Project Name: Wayl Bridge. Location of the Consultation: Gandetas.
	Location of the Consultation: Gandush
	Consultation conducted by: Munin Sof
	Date & Time: 19-Nov Pors 3. Pm.
	Name of PAF Abdul Majeed, Mohal Shafi Mushlay Alm Address of PAF Abdul Majeed, Mohal Shafi Mushlay Alm Address of PAF Abdul Majeed of Gh. Harsson come.
	- Address of PAF. Revision agencie fo Gih. Housson Come.
	Khasra number of Land Acquired: 414
	A Do you know that O3 Messa (quantity) of Land from Khasra Number 414 is being acquired by R&B Kashmir for the Construction of the Wayil Bridge over Nallah Sindh under Jhelum Tawi Flood Recovery Project?
	Nes/No
	B. What was the usage of the land being acquired by R&B Kashmir for construction of Wayil bridge?
	Response: - Sef Occupant -
	NO- crops - no Building.
	C. What crops you cultivate over this patch of land if any?
	A. Paddy B. Maize
	C. Wheat
	Others
	What type of structure was constructed on this patch of land if any?
	A. House
	B. Shop
	C. Building
	J Others
	None
	E. Were You/Your family consulted by the R&B-Kashmir before acquisition of the land?
	Aes/No



Rood Ricovi	Jhelum Tawi Flood Recovery Project-World Bank Funde
	F. Do you know about Private Negotiation Committee (PNC)Meetings held before finalizing the compensation of your land?
	G. Were you or your representative participated in the PNG-meetings?
•	H. Were you agreed with the decisions in the PNC?
	Is there any loss of Livelihood due to this Land Acquisition? Yes/No. Yes/No.
	· ·
C	any vilone & has been baken for borne time.
	Signatur HPAF
	Name of the PAF Mohd Shafi? Phone Number: 9306849521

129



Jhelum Tawi Flood Recovery Project-World Bank Funded

Sub Project Nam	ne: Waiyal	Bridge.	Grandelsal	
	Consultation: Gav	deschol - (
	onducted by: Humi			
	21-100-20	12.40	1 Pun.	
→ Khasra n	number of Land Acquired	2417)	Sto Ali Hold Khan. a Sty. Land from Khasra	
Number Wayii Br	106 \$ 417 is being ac idge over Nallah Sindh un es/No	quired by R&B Kashmir	for the Construction of the	
B. What wa Wayii bri		being acquired by R&B I	Kashmir for construction of	
	Tent type Y		offe & Tea data	-P.
ma	d of chairs.	t Tasles was	s present at the	1 wa
C. What cr	ops you cultivate over this	patch of land if any?		
	Paddy Maize			
427	Wheat			
	others Vo Cultivat	ion. Comm	ereil land.	
A B. C.	pe of structure was constr House X Shop X Building X Others	ructed on this patch of la	nd if any?	
E Were Y	y au Chair y data for roul/your tamily consulted yes/No	Shed of I coffe & Tea I by the R&B-Kashmir be	from with wake a dry fruits Kashui of the land?	[Oct

9419065020 Hole Person)



Jhelum Tawi Flood Recovery Project-World Bank Funded

F. Do you know about Private Negotiation Committee (PNC)Meetings held before finalizing the compensation of your land?

Yes/No

G. Were you or your representative participated in the PNC-meetings?

H. Were you agreed with the decisions in the PNC?

MES/NO (challangel)

I. Is there any loss of Livelihood due to this Land Acquisition?

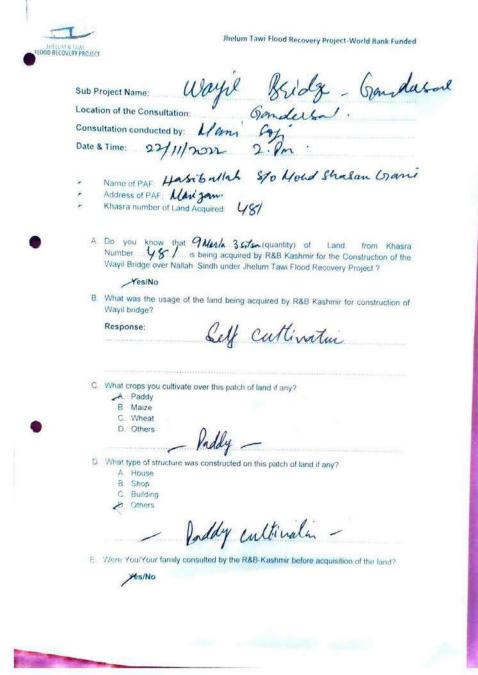
Yes/No

Remarks: The Ptc Meeting was challenged by Mh Zahoor then I Khan, They are claming that their property has got fragmented and its value is diminished and the land got fragments bits 3. Parts & is of no use. Of the proposent asks that whole churle of land should be aquained with Confersation of UT rates & Commercial Property rates as per law of fair compensation along with livelyhood last lose for 6-person &

All 2/1/2022

Name of the PAF 9906 865516 Phone Number:

Zahoo Alm I 94 Khan





Jhelum Tawi Flood Recovery Project-World Bank Funded

- F. Do you know about Private Negotiation Committee (PNC)Meetings held before finalizing the compensation of your land?
- G. Were you or your representative participated in the PNC-meetings?
- H. Were you agreed with the decisions in the PNC?

res/No

I. Is there any loss of Livelihood due to this Land Acquisition?

Remarks: The Crops have been taken

off (Harvested) before the Cand

has been taken by R&B.


Name of the PAF Halibullah Gamai

Phone Number:

		oject Name: Woyl Bridge on of the Consultation: Gunderla
		Itation conducted by:
U	ate &	Time:
*		Name of PAF: 481- Bronne Man Bronne Boushan Grand
>		Name of PAF: 481 - Street Mars 8000 applies a discourse of PAF: 485 - Grusham Akthan W/o Showkat Ad. Gand Khasra number of Land Acquired:
	A.	Do you know that
		/es/No
	В.	What was the usage of the land being acquired by R&B Kashmir for construction of Wayil bridge?
	B.	Wayil bridge?
		Wayil bridge? Response: Self Cultivation
		Way bridge? Response: Self Cultivation What crops you cultivate over this patch of land if any? Paddy B. Maize
		What crops you cultivate over this patch of land if any? Paddy B. Maize C. Wheat D. Others
	C.	Wast crops you cultivate over this patch of land if any? What crops you cultivate over this patch of land if any? A Paddy B. Maize C. Wheat D. Others What type of structure was constructed on this patch of land if any?
	C.	What crops you cultivate over this patch of land if any? A Paddy B. Maize C. Wheat D. Others What type of structure was constructed on this patch of land if any? A House
	C.	Wast crops you cultivate over this patch of land if any? What crops you cultivate over this patch of land if any? A Paddy B. Maize C. Wheat D. Others What type of structure was constructed on this patch of land if any?
	C.	What crops you cultivate over this patch of land if any? What crops you cultivate over this patch of land if any? A Paddy B Maize C Wheat D Others What type of structure was constructed on this patch of land if any? A House B Shop C Building

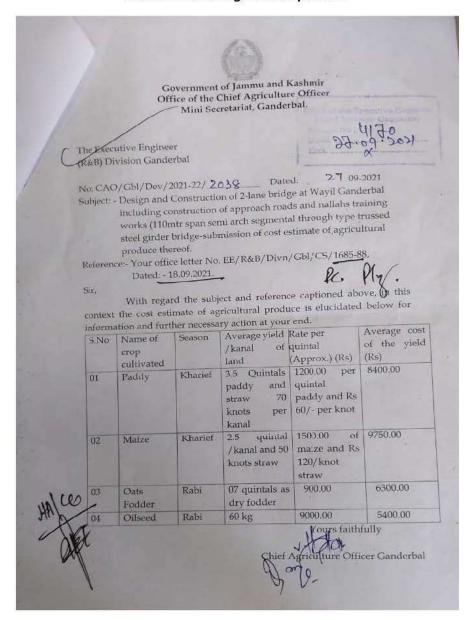
Yes/No

Jhelum Tawi Flood Recovery Project-World Bank Funded



Annexure XIII

Cost estimate of agricultural produce



Annexure XIV

Micro plan for each of the Project Affected Persons/Family

S. No.	Name of PAPs	S/o, D/o, W/o	Social Category	Type of impact	Vulnerability	LA agreed category	Land cost	Any other R&R Assistance	Total amount in INR
1,	Mohammad Yousuf Rather	S/o Abdul Sattar Rather	General	Loss of land	None	Acquisition through Private Negotiation	217956.92	NA	217956.92
2.	Bashir Ahmad Rather	S/o Abdul Sattar Rather	General	Loss of land	None	-do-	217956.92	NA	217956.92
3.	Abdul Majeed Lone	S/o Ghulam Hassan Lone	General	Loss of land	None	-do-	130800.05	NA	130800.05
4.	Mohammad Shafi Lone	S/o Ghulam Hassan Lone	General	Loss of land	None	-do-	130800.05	NA	130800.05
5.	Mushtaq Ahmad Lone	S/o Ghulam Hassan Lone	General	Loss of land	None	-do-	130800.05	NA	130800.05
6.	Zahoor Ahmad Khan	S/o Ali Mohammad Khan	General	Loss of land	None	-do-	4018281.14	NA	4018281.14
7.	Abdul Rashid Bhat	S/o Abdul Wahab Bhat	General	Loss of land	None	-do-	348627.46	NA	348627.46
8.	Abdul Rashid Zargar	S/o Mohd. Anwar Zargar	General	Loss of land	None	-do-	964829.30	NA	964829.30
9.	Ghulam Ahmad Zargar	S/o Mohd. Anwar Zargar	General	Loss of land	None	-do-	964829.30	NA	964829.30
10.	Noor Mohammad Zargar	S/o Mohd. Anwar Zargar	General	Loss of land	None	-do-	120493.03	NA	120493.03
11.	Gulshan Akhter*	W/o Showkat Ahmad Ganai	General	Loss of land	None	-do-	120493.03	NA	120493.03

12.	Mohammad Sidiq	S/o Ab. Razaq Ganai	General	Loss of land	None	-do-	177262.57	NA	177262.57
13.	Sami-ul-lah	S/o Gh Rasool Hafiz	General	Loss of land	None	-do-	92171.48	NA	92171.48
14.	Suna ullah	S/o Gh Ahmad Ganai	General	Loss of land	None	-do-	7080.39	NA	7080.39
15.	Habibullah Ganai	S/o Mohd. Subhan Ganai	General	Loss of land	None	-do-	14160.78	NA	14160.78
16.	Nisar Ahmad Lone	S/o Gh Moh-ud- Din Lone	General	Loss of land	None	-do-	595890.51	NA	595890.51
17.	Owner not known#			Loss of land			21241.16	NA	21241.16

Annexure XV

S	Name of the PAP	Location of	Khasra	Comp	ensation	Remarks	
No.		Land	number/ Side	Paid	Pending		
1	Mohammad Yousuf Rather S/o Abdul Sattar Rather	Wayil side Left Approach	409 Min		Pending	Verification of revenue papers is under process	
2	Bashir Ahmad Rather S/o Abdul Sattar Rather	Wayil side Left Approach	409 Min		Pending	Verification of revenue papers is under process	
3	Abdul Majeed Lone S/o Ghulam Hassan Lone	Wayil side Left Approach	414		Pending	PIU and Revenue department is ready	
4	Mohammad Shafi Lone S/o Ghulam Hassan Lone	Wayil side Left Approach	414		Pending	to disburse compensation but due	
5	Mushtaq Ahmad Lone S/o Ghulam Hassan Lone	Wayil side Left Approach	414		Pending	to internal land distribution issue between land owners, the disbursement of compensation has been put on hold till the matter resolved.	
6	Zahoor Ahmad Khan S/o Ali Mohammad Khan	Wayil side Left Approach	416 & 417		Pending	R&B has approached the AP to settle the Compensation issue few times but AP has denied any intervention and approached to the Court. Matter is subjudice. Compensation amount will be deposited in the Escrow Account.	
7	Abdul Rashid Bhat S/o Abdul Wahab Bhat	Wayil side Left Approach	417	Paid		Paid In Full	
8	Abdul Rashid Zargar S/o Mohd. Anwar Zargar	Mangam / Lar side Right Approach	480 Min & 490 Min	Paid		Paid In Full	
9	Ghulam Ahmad Zargar S/o Mohd. Anwar Zargar	Mangam / Lar side Right Approach	480 Min & 490 Min	Paid		Paid In Full	
10	Noor Mohammad Zargar S/o Mohd. Anwar Zargar	Mangam / Lar side Right Approach	480 Min	Paid		Paid In Full	
11	GulshanAkhter W/oShowkatAhmadGanai	Mangam / Lar side Right Approach	485 Min	Paid		Paid In Full	

12	MohammadSidiq Gani S/oAb.RazaqGanai	Mangam / Lar side Right Approach	485 Min	Paid		Paid In Full
13	Sami-ul-lah Hafiz S/oGh RasoolHafiz	Mangam / Lar side Right Approach	485 Min	Not paid	Pending	Payment Under Process
14	Sunaullah Ganai S/oGh AhmadGanai	Mangam / Lar side Right Approach	484 Min	Paid		Paid In Full
15	HabibullahGanai S/oMohd.SubhanGanai	Mangam / Lar side Right Approach	481 Min	Paid		Paid In Full
16	NisarAhmadLone S/oGh Moh-ud-DinLone	Mangam / Lar side Right Approach	482	Paid		Paid In Full
17	Mst. Shafiqa Parveen D/O Ghulam Rasool Mandoo	Mangam / Lar side Right Approach	486 Min	70 % Paid	30 % under process	30 % under process

Annexure XVI

BEFORE THE HON'BLE HIGH COURT OF JAMMU AND KASHMIR AND LADAKH (UT) AT SRINAGAR

IN RE:

WP (C) No. 1609 12021

Zahoor Ahmad Khan & Ors

Petitioners

V/S UT of J&K & Ors

Respondents

IN THE MATTER OF:

INDEX

S. No	Particulars	Details	Page No
1.	Urgency Memo		rage No
2.	Memo of Parties		1
3.	Dates and Events		2-3
4.	Writ Petition with Affidavit		4
5.	THE STATE OF THE S		5-14
2.20	Annexure-I	 19th June, 2019, the notification for acquisition of land was issued. 28.11.2020 Corrigendum to the said notification was issued. 	15-16
6.	Annexure-li	03.07.2019 Representation was made by the petitioner no. 1. 08.02.2021, another representation was made by the petitioner no. 1. 11.02.2021, Letter addressed by Asst. Commissioner to the Deputy Commissioner, Ganderbal. 25.01.2021, Asst. Commissioner addressed letter to the Divisional Commissioner.	14-5
7.	Interim Application with affid	avit	25.20
8.	Meta Data Form	License No. 158/91 Phone No. 9419000384 Email id : nazirbeig226@gmail.com	52-5
9.	POA		: :30

Settled by:

Petitioners through counsel

N. A BEIG SENIOR ADVOCATE

M/S N. A BEIG & ASSOCIATES

PLACE:- SRINAGAR DATE: 09.08.2021

SZFI VANZOOR Advocate



BEFORE THE HON'BLE HIGH COURT OF JAMMU AND KASHMIR AND LADAKH (UNION TERRITORY) AT SRINAGAR

WP (C) No...../2021 (Fresh)

IN RE:

Zahoor Ahmad Khan & Ors

Petitioners

V/S UT of J&K & Ors

Respondents

IN THE MATTER OF:-

Urgency Memo

MAY IT PLEASE YOUR LORDSHIPS:-

The petitioners most humbly submit as under:-

- That the petitioners have filed the above-titled writ petition before this Hon'ble Court which is being of urgent nature to be listed before the Hon'ble Court at an earliest date.
- That the petitioners have approached to this Hon'ble Court through the medium above titled writ petition, which deserves consideration by this Hon'ble Court at an earliest date.
- 3. That since the matter is of very urgent nature as far as the protection of rights of the petitioners are concerned and therefore, it would be in the ends of justice, if the above titled writ petition is listed before the Hon'ble Court for consideration at an earliest date, in view of the urgency stated herein above.

In the premises, it is therefore, prayed that this Hon'ble Court be pleased to list above titled writ petition before the Hon'ble Court an earliest date.

Petitioners through counsel

Settled by:

N. A BEIG SENIOR ADVOCATE M/S N. A BEIG & ASSOCIATES

PLACE:- SRINAGAR DATE: 09.08.2021

Advocate

ANZOOR

Annexure XVII

4/	1		ىزارى	(ا) عمداریمانیک	-io cuit	ازمرت روز العام المنو	
acquisition meta of the bridge a les teh of Dis	· la	e	غرن:- <u>ع</u>				
	-	t .			• • • •	. Ju_10	
" (3/1/	15/2	15	200	2 166 6 60 V	10 10 10 10 10 10 10 10 10 10 10 10 10 1	مع مر مررح مال لئے 6 مزید حث ہر مول کی۔ برحول من کو سے الدیا راں دراں میں کے ارث	,
- just	المحال الم	ring.	. O., .,.		راد در الراد الله الله الله الله الله الله الله ال	Jil John Jugo	it.
	שי	180	-	قمر بونعذ وله أفر ارای شار لرنم که آب	فِرُهُ وَرُهُ الْمُ	المردوسة وليشرا فرور أوري المركب إن وشري ف هالي ميوه مشمار الكوركذ مؤم	
is .	-	w	,	عدا تحدو وارش وشائد اور ان دور وارد در اور	_\disp\disp\disp\disp\disp\disp\disp\disp	عبدالجميدو فرخفه ونزم اقر وحشان افرل ازوس مان رو	
	0/5	IL	1	رادندی (طاعمر) مفحوفه فود	13 000	ناورلدر قال لهما كار فان ت مختر بكوم وستره	414
Sajad Ahmad Paterori Halsa TelstilDist	Ganlee	2		en en		MB.TEHSILDAR GANDERBAL	
					Sci	anned with CamScanner	

. /		(2)		
List .	5-100 P	ناپررافرفار رسالی کری کری	دا کی سیمار تم الال	نځ د لا چارول نطورلعرن لوبرې له فون	3
	4 F - 1	المراب الرسمال	ميره فور منوسي الله	م ورافره الدور عی ایر داد م کو فخذه پیری نورشهر رابیر وعدام شرون ایراره ب	, 612
		عدائر تثيرون عبدالوه ب من <u>ع</u> يز) من مرس	<i>, , ,</i>	م منگر مرمنگر	_
	2 1 1	مقرفه المرام	· 8) 50 6 6 9 5	شارات دع حب رسرمردفر خردوم	<u>۴</u>
	ر ۲ ه	مفره رکار	المورة المركار	1/	47,
	2	حقور راه ر	المحرود الما	11	rig
			ی ن	و رورسین _ روا	0
IM A			\	فارورت موات = که	(3)
Scied Ain ad Catwari Halqa		en	MAIB TO LOAR	ار در ار کار از کار اور از ایک	111
ŗ.			. 30/	Scanned with CamScanner	1

از دف رنانب محقیر آر کارزیل Acquisitor of land for Construction of Just Cane Bridge at waite Garder Sal. نوشى منام: عبرالرشير ولوعبرالويهاب سطى مانه: برزهام عيل المنيل ماملم منزج مزاد العدر كونست أيل الما Bank of me Adkar, Cord in / (b) (vi) il of i with دفتر ما الدرام كالابل من ما حدل معاوت مريخ أرب معامله الشريفور بيونر على يزك عربر الدور NO) OP/NTG/23/1505 DT: 61/02/2023 نقل بالله: والمع على على الله ری حاب رکھینے کے ربویز کانوبل لفری اطال ع مالی ۔ ربی حاب محقیلوار الکانوبل کفیری اطال ع مالی م ا) ووليدار عل في المرواروهم إر روش بنوا كالعرليق خالفه والي (ب)

Acquisition of land for Construction of just of two lane Bridge at waifer Garder Sal. مؤرطی بنام :- فحد لوسف و برشر را اگر لران مقار را مقر ما لدنه والمراو مقبل و منلع محالاً الراس -معامل منزج منوان العدر كونست أيل نام للجا Bank of me Adhar land in 1 (b) (vi) il of in ette رف مر المعادم المعارف من ما حقول معاوت مرفع م كري مامله الريقور بور عل يرك عربر الدور NO:-OP/N16/23/15a Dated 1. 01-02-2023 نقل بالله - المرابع على المرابع الأرب المرابع المالع فالله - المالع فالله على المرابع المالع فالله - المالع فالله -6) حباب راطبیع کی دربین کی افزیل کفری اطال ع بالی -رسی) حباب محقیلدار کافزیل کفرین اطال ع یا ی م ى وركبيار على فرالمرواروهم إر رنوش بزا كالعوريق مالعم وابن ربى-

از دفتر ناب کفر (در مارزا دادتم .. دوه - ده ۱۰۰ Acquisition of land for Constantin Willed Garder Sal. نوشی بنام: - ظهور الدوفان ولوعلی فحد خان ماند، می مروسی نوشی بنام: - نظر روزگر -ماملم مزرجم مزاد العدر كونبت أيك نام كلها Bank of me Adkar land in / Phi (vi) is firetto دفتر Collectorate کالزیل میں یا حقول فعادفتم مدیق كريب معامله الشريقور ببور عل برك عزير الدر نقل بالله- الله على على والله على المن المالية والله على الله على رد مراب را مرابط من ربور کی افریل کفری اطال ع فالی رود من اطال ع فالی مردد من اطال ع فالی مردد من اطال ع فالی م ى، فوكرا مال فيه المرواردهم: ونوش بزا كالعرلق مالطه والمي أبي-

از دونر نام کفیرلدار کارزار وافترار دوند-دوراه Acquisition of land for Constantin of Just and Bridge al waiter Garder Sal. دور المي مام : عمر المجرير وقر رفيع ومنه اق الرك الركان علام من لون ما منان والملو عقِل و صلع كالأول معامل منزج منزل العدر كونست أيل نام الما Bank of no Adkar, land in 1 (b) (in) is of alle دفتر ما الدرام كالأربل في يًا حقول معاوت مريق كري - معاملة الشريقور بيونر على يوك - عزير الدور No: 07/NTG1/23/1507 Dt: 01-02-2023 نقل بالله... الم الله على المن مالا بالله عوال الله على م ری حاب رکیسال کے درین کافریل لفری اطال عوالی ۔ رص) حاب محصلوار الحافریل تعری اطال عوالی ۔ ى قولىدار على في المرواردهم: رنوش بزا كالعرلتيل خالط والن أن

Acquisition of Land for Construction Of Two Land Bridge at Wailoo, Ganderbal

Subject: Notice served to:

- 1. Zahoor Ahmad khan S/o Ali Mohd Khan R/o Mukpatri , Nowshera
- 2. Ab. Rashid S/o Ab. Wahab Bhat R/ Burzhama
- 3. Mohd. Yousaf and Bashir Rather S/o Satar Rather, R/o Wayiloo
- 4. Ab. mazjid, Mohd , Mohd Shafi and Mushtaq S/O Ghulam Hassan R/o Wailoo

Vide letter no OP/NTG/23/1508/1506/1509/1507 notices have been served to above mentioned persons by the Naib Tehsildar, Ganderbal to visit his office for collecting their compensation along with Adhar Number and Bank Account details.

Naib Tehsildar, Ganderbal Kashmir



OFFICE OF THE DEPUTY COMMISSIONER GANDERBAL

Mini Secretariat, Ganderbal (Fax/Tele-0194-2416141)

> URGENT Land Acquisition

Shri Zahoor Ahmad Khan S/O Ali Mohammad Khan R/O Mukhta Pukhri Nowshehra Srinagar.

Subject:- Acquisition of land for construction of approach road to Wayll Bridge over Nallah Sindh situated in estate Wayil Tehsil and District Ganderbal.

NOTICE

Whereas, an indent was placed before this Collectorate by the Chief Engineer, R&B Kashmir for acquisition of land for construction of "approach road to Wayil Bridge" vide letter no. CE/R&B/K/PLG/4615-17 dated: 15-05-2019.

Whereas, after receiving the indent from the Chief Engineer Kashmir, the acquisition proceedings were initiated and the Tehsildar Ganderbal and Tehsildar Lar furnished revenue papers viz. Khasra Paimaish, Extracts of Jamabandie, Girdawari and Aksi Shajra vide letter no. 555/OQ/TL/Gbl Dated: 05-11-2018 and 429/OQ/TL Dated: 15-03-2019, respectively.

Whereas, the notification under sec. 4(1) of the J&K Land Acquisition Act 1990 Smvt was issued vide no. DCG/LAS/19/190-200 Dated: 13-06-2019 followed by the Corrigendum vide no. DCG/LAS/20/F-28/2726-33 Dated: 26-11-2020 and subsequently objections u/s 5(a) of the Land Acquisition Act were invited therein from the land owners / interested persons with regard to the acquisition.

Whereas, an application was submitted by you for acquiring your whole portion of land measuring 03 Kanal & 01 Marla stating that the remaining un-acquired land becomes useless on spot. The matter has been taken up with the indenting department (R&B) on which said department has agreed in the meeting held on 05-07-2021.

Whereas, the Private Negotiation Committee Meeting was convened on 05-07-2021 for village Wayil under the chairmanship of District Collector Ganderbal in which the land owners and other members of the Committee participated. The negotiation was successfully concluded and after making deliberations with the land owners and indenting department, a rate of Rs 12.25 Lacs per Kanal was fixed.

Whereas, you were personally present in the PNC Meeting and have signed the PNC sheet and as such have agreed the mutual agreement (Consent Award) made on 05-07-2021 in the PNC meeting.

Whereas, all formalities as per the estimate Land Acquaition and 1990 Smvt were completed in all respects viz. Issuance of notification sec. 4(1), conducting of PNC Meeting etc.

In view of the above, you are hereby infimated through the medium of this notice to immediately submit your bank account details and copies of the identification proof to this Collectorate so that your due compensation amount of Rs1881736/=(Eighteen Lac Eighty One Thousand Seven Hundred and Thirty Six) for the land measuring 17 Maria & 5 % Sirsaie under survey no. 416 Min and 13 Maria & 01 Sirsaie under survey no. 417 Min of estate Wayil involved in the acquisition of construction of approach road to Wayil Bridge shall be released in your favour accordingly.

No: - DCG/LAS/23/1593 -95 Dated: - 30 -01-2023 Collector Land Acquisition (R)
Assistant Commissioner Revenue
Ganderbal

Copy to the:-

- Executive Engineer R&B Division Ganderbal for favour of information.
- Tehsildar Ganderbal for favour of Information and with the request to serve the notice to the applicant with proper receipt under intimation to this office.
- PA to the Deputy Commissioner for kind information of the Deputy Commissioner, Ganderbal.

Scanned with CamScanner